1	Rollingwood Commercial Corridor Project –Draft
2	
3	Exhibit A
4	
5 6 7 8 9 10	All text which is <u>underlined</u> denotes addition of new text. All text which is <u>stricken through</u> denotes removal of existing text. All other text is existing, unchanged text. Any existing text which has been omitted shall be considered unchanged. All text which is both between braces { } and <i>italicized</i> , is for document organization and reference only and is not intended to be adopted. The Code of Ordinances of City of Rollingwood, Texas, Part I, Chapter 24 and Part II, Chapters 101,103 and 107 are hereby amended as follows:
11	
12	{Revisions to Chapter 24. Signs and Advertising, Article II. Sign Regulations}
13	CHAPTER 24 – SIGNS AND ADVERTISING
14	ARTICLE II. – SIGN REGULATIONS
15	DIVISION 1. GENERALLY
16	Sec. 24-19. Definitions.
17 18	The following words, terms and phrases, when used in this article, shall have the meanings ascribed to them in this section, except where the context clearly indicates a different meaning:
19 20 21 22	<u>A-Frame sign</u> means a temporary sign constructed in such a manner as to form an "A" or a tent-like shape, hinged or not hinged at the top with each angular face held at an appropriate distance so as to be adequately secured by a supporting member. These signs may also be referred to as sandwich board signs.
23 24	<i>Animated sign</i> means signs and lighting that, in whole or part, move, rotate, flash, reflect, blink, change color, or simulate motion in any manner.
25 26	Awning sign means a nonilluminated building-mounted sign that provides additional functionality as shelter.
27 28 29 30	<i>Back-lit channel letter</i> means a channel letter that contains a clear or transparent back and either an internal light source with an opaque face or an internal light source with a translucent face. The background illumination portion of a back-lit channel letter is commonly referred to as halo lighting.
31 32	<i>Banner</i> means an on-premises temporary sign composed of lightweight material for promotional use to announce grand openings of business establishments.
33	Building official means the city's building official or his authorized representative.
34 35 36	<i>Changeable electronic variable message sign</i> or <i>CEVMS</i> means a sign which permits light to be turned on or off intermittently or which is operated in a way whereby light is turned on or off intermittently, including any illuminated sign on which such illumination is not kept

37 stationary or constant in intensity and color at all times when such sign is in use, including an

LED (light emitting diode) or digital sign, and which varies in intensity or color. The term

<sup>39</sup> "changeable electronic variable message sign" does not include a sign located within the right-of-

40 way that functions as a traffic control device and that is described and identified in the Manual

on Uniform Traffic Control Devices (MUTCD) approved by the Federal Highway Administrator
 as the national standard.

*Channel letter* means a fabricated or formed three-dimensional letter that may accommodate
 a light source.

45 *Channel logo* means a fabricated or formed three-dimensional logo that may accommodate 46 a light source.

47 *Church building* means a building used as a church in a GI zoning district.

48 *Commercial building* means a building located in the Commercial District (C) with a retail 49 use permitted in the C-2-zoning district.

50 *Contractor sign* means a temporary sign erected on the premises where construction, 51 alteration, or improvement is taking place.

52 *Dimensional letter* means a nonilluminated letter, logo or symbol, either cut out, cast, 53 molded or fabricated in material such as metal or plastic to create a raised condition.

54 *Directional real estate sign* means a temporary sign directing traffic to an event occurring at 55 the premises that are held for sale or lease. The sign may or may not be located on the premises 56 held for sale or lease.

57 *Erect* means to construct, alter, reconstruct, install, place, attach, hang, suspend or affix, 58 including painting or any physical operation required for construction of a sign, including, but 59 not limited to, excavation, site clearance, and land fill.

*Establishment* means one business, organization, professional office, store, or other entity
 located in a professional and business office commercial district (C-1), a business district (C-2),
 a hospital district (H), or a planned unit development district (PUD) and engaged in activities
 allowed in such zoning districts.

*Exposed neon sign* means any sign that exposes neon glass tubing to public view, including neon window signs, open face channel letters, or border or architectural neon.

*Front-lit channel letter signs* means any sign designed to permit internal lighting to illuminate a translucent channel letter face.

*Government building* means a building used as a government office in a GI zoning district.

69 *Hospital building* means a building used as a hospital in a hospital (H) zoning district.

70 *Illuminated awning* means an awning that is back-lit or internally illuminated.

*Logo* means a letter, symbol or sign used to represent goods, identity or service.

72 *Menu/message/marquee sign* means a sign structure with manual or electronic changeable

text or permanent text, including reader boards, electronic message displays, pricing displays, or
 time and temperature displays.

*Monument sign* means an on-premises freestanding sign that is supported by a pedestal or other solid foundation in or upon the ground.

*Multiple-establishment complex* means a building or series of buildings located on a
 common site or contiguous sites designed as a unified development occupied by more than one
 establishment. A shopping center containing more than one establishment, or an office building
 containing more than one establishment, are examples of multiple-establishment complexes.

81 *Office building* means a building primarily providing office space for businesses, 82 organizations, professionals, and individuals, and perhaps providing auxiliary services for the 83 tenants of the building, such as a snack bar.

84 *Off-premises sign* means a sign of a business, organization, professional office, store or 85 other establishment that is not appurtenant to the use of the premises on which it is displayed.

*Painted wall sign* means a sign, including lettering, logos or murals, applied or attached
 directly to a building surface.

*Personal sign* means a temporary sign displayed by a resident on the resident's lot
 advertising personal events, including, but not limited to, garage sales, birthdays and lost pets.
 Such sign includes signs that are erected for the purpose of informing the public of that person's
 religious, philosophical, or similar beliefs, including viewpoints concerning current events of a
 nonpolitical nature.

*Political sign* means a temporary sign in support of a political candidate or issue in a future
 city, county, state or national election. The term "political sign" includes signs that are erected
 for the purpose of informing the public of that person's political beliefs, including viewpoints
 concerning current events of a political nature.

*Portable sign* means a readily removable temporary sign or other advertising device that
 may be erected at successive locations. A newspaper vending rack and A-Frame sign are is not a
 portable signs under this article.

*Projecting sign* means a nonilluminated building-mounted sign with the faces of the sign
 perpendicular to the building fascia.

102 *Public view* means the view as seen from any public street or residential property.

*Real estate sign* means a temporary sign located on premises indicating that the premises, or a portion thereof, are for sale, lease, or rent.

105 *Roof-mounted signage* means a building-mounted sign erected on the roof of a building.

*Sign* means the display of any letters, numerals, symbols, images, messages, or anything
 else that is intended to advertise or promote any establishment, place, goods, services, activities,
 or events, or provide information to persons viewing the display.

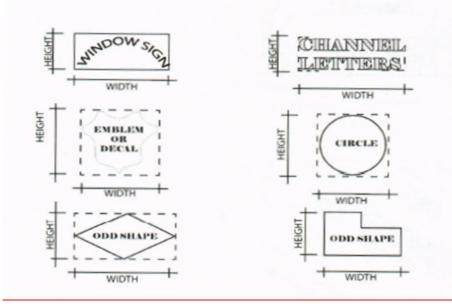
- 109 *Single establishment* means one establishment that is the sole occupant of a building on one 110 lot and not a part of a multiple-establishment complex.
- 111 <u>Store window sign means a sign that is visible through a window or transparent door of a</u>

building that is oriented in a manner establishing an intent to be viewed off-premises or from

- 113 public or private roadways. This term excludes signs displayed inside of buildings primarily for
- 114 patrons on the premises.

- 115 *Surface area of a sign* means the total surface area of a sign with a distinguishable frame or
- background edge includes the surface area within the frame or edge plus the front surface of any
- frame. The total surface area of a sign without a distinguishable frame or background edge
- includes the surface area of all letters or symbols in the sign plus all space within and between the letters or symbols. The surface area shall be seleviated using an imaging restored by the
- the letters or symbols. <u>The surface area shall be calculated using an imaginary rectangle which</u>
   fully contain all extremities of the sign, including the frame, all words, numbers, figures, designs,
- fully contain all extremities of the sign, including the frame, all words, numbers, figures, designs or trademarks. Only one surface of a two-sided freestanding sign is counted if the two sides are
- back to back, have identical content, and are not separated by more than four feet at the widest
- 123 point. See exhibit below for examples of calculating sign area:

### DETERMINING THE TOTAL FACE AREA OF A SIGN



124

*Temporary sign* means a nonilluminated sign not intended for permanent installation.

126 *UL* means underwriters' laboratory.

Wall/pole-mounted cabinet sign means a sign structure consisting of a frame and faces that
 has exposed pole supports or is wall mounted, and includes structures containing pan-formed
 faces, Lexan faces, Plexiglas faces, flexible faces, or wood faces.

*Wayfinding sign* means a nonilluminated single or double post mounted directional sign,
 which is limited to street names, entrance points, exit points, reserve parking areas, and critical
 locations within a property's internal traffic area. Wayfinding signs enable a person to find his
 way to a given destination through the use of effective signage.

*Wrap-around awning* means an awning that is installed on a building in a place other thandirectly over a door entrance or window frame.

*Zoning district* means a zoning district shown on the official zoning map of the city.

### 137 Sec. 24-20. Administration.

- (a) The building official will administer and enforce the provisions of this article. The duties of
   the building official will include the issuance of permits as required by this article, as well
   as the responsibility for ensuring that all signs comply with this article.
- (b) The building official will make such inspections as necessary to initiate appropriate action
   to bring about compliance with this article if any inspection discloses any instance of
   noncompliance.
- 144 (c) The building official will investigate any complaints of alleged violations of this article.

### 145 Sec. 24-21. Notice of violation; correction of violations; penalty.

- (a) If the building official finds that any sign is erected or maintained in violation of the
   provisions of this article, the building official will give written notice by certified mail to
   the owner of the sign and the owner of the property on which the sign is located.
- (b) If the owner of the sign fails to remove or alter the sign as required by the building official
  within 15 days after the mailing of a written notice as required in subsection (a) of this
  section, the city may remove the sign at the expense of the owner of the sign or the owner of
  the property on which the sign is located and may use other legal remedies available to the
  city.
- (c) Any person convicted of a violation of any provision of this article by a court of competent
   jurisdiction shall be fined in an amount not to exceed \$500.00 for each violation. Each day
   of violation after the 15-day period allowed under subsection (b) of this section constitutes
   one violation.

### 158 Sec. 24-22. Appeals.

- (a) An appeal may be made to the city council by any person aggrieved by an action of the
  building official. Such appeal, specifying the grounds thereof, must be filed with the city
  secretary within ten days from the date the building official mailed the notice as required in
  section 24-21(a). The building official will promptly transfer to the mayor all papers
  constituting the record upon which the action being appealed was taken. These papers will
  be made available to the city council for purposes of the appeal. The filing of an appeal
  stays all proceedings related to the action being appealed.
- (b) The city council will have the following authority with respect to appeals:
- 167 (1) To hear and decide appeals where it is alleged there is an error in any order, 168 requirement, decision, or determination made by the building official; and
- 169 (2) To reverse or affirm, wholly or partially, or modify the order, requirement, decision, or
   170 determination being appealed and make such order, requirement, decision or
   171 determination as the city council determines ought to be made.
- (c) The concurring vote of four councilmembers will be necessary to reverse or change any
   order, requirement, decision, or determination of the building official, or to decide in favor
   of the person making the appeal.

### 175 Sec. 24-23. General requirements.

- (a) No person shall construct, alter or move any sign or any portion thereof, or cause the same
   to be done, without first obtaining a sign permit as required under the city construction code
   from the building official. All sign permits shall expire after a period of six months except
   for temporary sign permits as described in section 24-93.
- (b) No sign may be erected or maintained in such manner as to obstruct the view of operators of
   motor vehicles, or at any location where, by reason of position, shape, size, color or
   illumination, it may interfere with, obstruct the view of, or be confused with any authorized
   traffic sign, signal or device.
- (c) No person may place, erect or maintain or cause the placement, erection or maintenance of any sign on any tree, utility pole, fence, retaining wall, easement or right-of-way, <u>unless</u>
   specifically authorized by this article.
- (d) No person may place, erect or maintain or cause the placement, erection or maintenance of
   any sign upon any city property without the prior approval of the city council.
- (e) Unless expressly authorized or allowed under this article, no signs are permitted within the city.
- (f) All single establishments or multiple-establishment complexes must display building street
   address numbers on signage in compliance with the provisions of this article and the
   uniform fire code.
- (g) No sign on a lot zoned Commercial District (C) shall face an adjacent residentially zoned
   <u>lot.</u>

### 196 Sec. 24-24. Prohibited signs.

- All signs not expressly permitted under this article or exempt from regulation in accordance with section 24-26 or that do not conform to the requirements of this article are prohibited in the city. Such signs include, but are not limited to:
- 200 (1) Animated signs;
- 201 (2) Exposed neon signs;
- 202 (3) Front-lit channel letter signs;
- 203 (4) Illuminated awnings;
- 204 (5) Wrap-around awnings;
- 205 (6) Menu/message/marquee signs;
- 206 (7) Off-premises signs;
- 207 (8) Painted wall signs;
- 208 (9) Portable signs;
- 209 (10) Roof-mounted signage;
- 210 (11) Wall/pole-mounted cabinet signs;
- 211 (12) Externally illuminated signs; and

212 (13) Changeable electronic variable message signs.

### 213 Sec. 24-25. Maintenance; liability.

- (a) All signs must be properly maintained in good repair and appearance. The sign and all
  braces, bolts, supports, frame and fastenings must be free from deterioration, termite
  infestation, rot, or loosening. The building official is authorized and directed to order the
  painting, repair, or removal of a sign, or make other improvements as necessary to alleviate
  a hazard to public health, safety or welfare.
- (b) The provisions of this article will not be construed as relieving or limiting in any way the 219 responsibility or liability of any person erecting or owning any sign from personal injury or 220 property damage resulting from the placing of the sign, or resulting from the negligence or 221 willful acts of such person, or such person's agents, employees or workers, in the design, 222 construction, maintenance, repair or removal of any sign erected in accordance with a 223 permit issued under the provisions of this article. Nor should this article be construed as 224 imposing upon the city or its officers, employees or representatives any responsibility or 225 liability by reason of the approval of any signs, materials, or devices, or taking any other 226 action under the provisions of this article. 227

#### 228 Sec. 24-26. Exempted signs.

The provisions of this article shall not apply to the following signs: 229 (1) Memorial signs or tablets, or names of buildings and date of erection when cut into any 230 masonry surface or when constructed of cast bronze or other metal; 231 (2) Signals, markers or signs erected by state or local government for traffic control or 232 informational purposes; 233 Temporary decorations or displays that are clearly incidental to and customarily or (3) 234 commonly associated with any national, local or religious holiday or celebration, 235 provided that such decorations or displays are maintained in an attractive condition and 236 do not constitute a fire, traffic or pedestrian hazard; 237 (4) Temporary or permanent signs erected by public utility companies or construction 238 companies to warn of danger or hazardous conditions, including signs indicating the 239 presence of underground cables, gas lines and other devices; 240 (5) Signs displayed by a civic organization up to three days before and on the meeting day 241 of such organization if such signs do not exceed four square feet in surface area on 242 each of the two sides: 243 (6) Residential nameplates, residential address numerals, and notices that property is 244 protected by a security company or neighborhood watch; 245 (7) Newspaper names and prices on vending racks; 246 (8) Personal signs; 247 (9) Political signs. 248 Secs. 24-27-24-55. Reserved. 249

250		DIVISION 2. PERMIT						
251	Sec.	24-5	56. R	equired; expiration.				
252 253 254	-	ired	by th	on may erect a sign within the city without first obtaining a permit to do so if is article. If the work authorized by a permit issued under this article is not within 60 days after the date of issuance, the permit becomes null and void.				
255	Sec.	24-5	57. A	pplication.				
256	(a)	App	licati	ion requirements.				
257 258 259 260		(1)	app] offic	erson desiring to erect a sign requiring a permit under this article must file a written lication for the permit. The permit application must be filed with the building cial and must be accompanied by the fee prescribed by the city, together with the owing information:				
261 262			a.	The name, address and telephone number of the person making application and the owner of the premises upon which the proposed sign is to be located;				
263 264			b.	Written consent to the application from the owner of the premises upon which the proposed sign is to be located;				
265 266			c.	A site plan depicting the exact location of the proposed sign on the premises, if applicable; and				
267 268 269 270 271			d.	An elevation and specification drawing, to scale, of the proposed sign showing the message to be depicted on the sign, the dimensions of the sign, the materials that will be used in the construction of the sign, lighting devices (if any) that will be used to illuminate the sign, and the method by which the sign will be constructed, attached to the building or placed in the ground, and any associated landscaping.				
272 273		(2)		specification drawing for a monument sign must bear the signature and seal of a stered professional engineer.				
274 275	(b)			<i>iling</i> . The application will not be deemed to have been filed until all information, tation and fees required by this article have been received by the building official.				
276	Sec.	24-5	58. A	pproval or denial.				
277 278 279 280	(a)	erec the l	t a si build	ding official will approve, approve with conditions, or disapprove an application to gn within 30 working days following the day the application was filed. Failure of ing official to approve, approve with conditions, or disapprove an application e prescribed time will constitute approval of the application.				
281 282	(b)			icant must comply with all conditions imposed by the building official with respect val of an application.				
283 284	(c)	No s offic	-	requiring a permit may be erected until such permit is issued by the building				

285 Secs. 24-59—24-89. Reserved.

### DIVISION 3. STANDARDS FOR SPECIFIC TYPES OF SIGNS

#### 287 Sec. 24-90. Monument signs.

288 (a) Monument sign table.

Sign Type	Commercial <u>&amp;</u> Office Building		Hospital, Church or Government Building	Residential
Monument sig	n Yes	Yes	Yes	Not permitted

289

286

290 Table legend:

- "Yes" indicates this sign type is allowable under the conditions outlined below.
- "Not permitted" indicates this sign type is not allowed.
- (b) *Information on sign*. The information display on a monument sign is limited to the name
  and logo of residing establishments (except, during such time the premises is for held for
  lease, it may include a "for lease" display).
- (c) Design and construction standards. Monument signs must be designed and constructed in
   accordance with the following standards:
- 298 (1) If internally illuminated, the monument sign must:
- 299a.Be designed and constructed in accordance with applicable UL specifications and300requirements and must exhibit the appropriate UL certification; and-
- 301b.Use either 30 milliamp neon glass tubing that is 15 millimeters in size and302Lighting must be white in color 6500 white in color or high output fluorescent303lamps.
- 304 (2) Monument sign materials must be noncorrosive, including, but not limited to, the
   305 frame, bolts, shields, brackets, paint, vinyl, and aluminum.
- 306 (3) Monument sign faces must be either back-lit channel letters or routed aluminum panel
   307 faces that are backed with either Plexiglas or up to a maximum one-half inch push 308 through type Plexiglas.
- A monument sign containing a routed aluminum panel face may have an internally lit
   or back-lit lighting application.
- (5) Monument signs must display the building street address number, in four-inch metal
   letters, on all visible sign faces.
- 313 (d) *Number of signs permitted; dimensions and setback requirements.*
- (1) For properties with less than 100 lineal feet of right-of-way frontage, the surface area
   of the monument sign may not exceed 24 total square feet.
- For properties with more than 100 lineal feet of right-of-way frontage, the surface area of the monument sign may not exceed 48 total square feet.

- (3) A monument sign may not exceed eight feet in height above the highest point in the
   natural grade immediately adjacent to the base of the sign.
- 320 (4) A monument sign must be set back at least ten feet from the boundary line of the321 property.
- (5) Properties with less than 400 lineal feet of right-of-way frontage may have only one
  monument sign on the premises. Properties with more than 400 lineal feet of right-ofway frontage may have up to two monument signs on the premises; provided, however,
  the monument signs must be spaced at least 100 feet apart.
- 326 Sec. 24-91. Building-mounted signs.
- 327 (a) Building-mounted sign table.

Building- Mounted Sign Type	Commercial <u>&amp;</u> <u>Office</u> Building	Office Building	Hospital, Church or Government Building	Residential
Channel letter (illuminated)	Yes	Not permitted	Not permitted	Not permitted
Channel logo (illuminated)	Yes	Not permitted	Not permitted	Not permitted
Dimensional letter (nonilluminated)	Yes	<del>Yes</del>	Yes	Not permitted

328

- 329 Table legend:
- "Yes" indicates this sign type is allowable under the conditions outlined below.
- "Not permitted" indicates this sign type is not allowed.
- (b) *Channel letters*. Channel letters must be designed and constructed in accordance with the following standards:
- 334 (1) Channel letters:
- a. If illuminated, must have opaque side walls.
- b. If illuminated, must be designed and constructed in accordance with applicable
  UL specifications and requirements and must exhibit the appropriate UL
  certification.
- c. If illuminated, <u>lighting must be white in color must use 30 milliamp neon glass</u>
   tubing that is 15 millimeters in size and 6500 white in color.
- 341d.Must be constructed of aluminum faces that are at least 0.090 inches thick,342aluminum returns that are at least 0.063 inches thick and have a depth of at least343three inches.
- e. Must contain clear Lexan backs that are at least 0.019 inches thick.

345 346			f.	Must be mounted using an individual reverse mounting method that has at least a two-inch standoff.
347			g.	Must be painted with two-stage automotive acrylic paint.
348			h.	Must have a painted white interior.
349		(2)	Cha	annel letter displays on a building-mounted sign may contain:
350 351 352			a.	One horizontal line of lettering, not to exceed 24 inches in height, with no more than one 24-inch-in-height logo that may not exceed four square feet in total surface area; or
353 354 355			b.	Two horizontal lines of lettering, not to exceed 30 inches in height, with no more than one 30-inch-in-height logo that may not exceed six square feet in total surface area.
356 357	(c)			<i>logos</i> . Channel logos must be designed and constructed in accordance with the g standards:
358		(1)	A c	hannel logo:
359			a.	If illuminated, must contain opaque side walls.
360 361			b.	If illuminated, <u>lighting must be white in color</u> must use 30 milliamp neon glass tubing that is 15 millimeters in size and 6,500 white in color.
362 363 364			c.	If illuminated, must be designed and constructed in accordance with applicable UL specifications and requirements and must exhibit the appropriate UL certification.
365 366 367			d.	Must be constructed of aluminum backs that are at least 0.063 inches thick, aluminum returns that are at least 0.040 inches thick and have a depth of at least five inches.
368			e.	Must contain clear Lexan backs that are least 0.019 inches thick.
369 370 371			f.	Must contain a translucent Plexiglas face that is at least 3/16-inch thick with an ultraviolet light-resistant vinyl overlay that is designed to resist fading for five years.
372 373			g.	Must contain a trim cap that is at least one inch thick, but not more than two inches thick.
374 375			h.	Must be mounted using an individual mounting method that has at least a two- inch standoff.
376			i.	Must be painted with two-stage automotive acrylic paint.
377			j.	Must have a painted white interior.
378		(2)	A c	hannel logo display on a building-mounted sign may contain:
379			a.	One logo, not to exceed 24 inches in height or four square feet in total area; or
380			b.	One logo, not to exceed 30 inches in height or six square feet in total area.

381 382	(d)		<i>tensional letters</i> . Dimensional letters may not be illuminated. Dimensional letters must lesigned and constructed in accordance with the following standards:
383		(1)	Dimensional letters must:
384 385			a. Be constructed of noncorrosive metal, including, but not limited to, the bolts, mounting brackets, and sign faces.
386 387			b. Be mounted using an individual mounting method that has at least a one-quarter inch standoff.
388			c. Be painted with two-stage automotive acrylic paint.
389 390			d. Have ultraviolet light-resistant vinyl overlay faces that are designed to resist fading for five years.
391 392		(2)	Dimensional letters on a building-mounted sign must be at least one inch deep, but no more than three inches deep.
393 394	(e)		<i>teral standards for signs on commercial buildings.</i> General guidelines and restrictions building-mounted signs on a commercial building are as follows:
395		(1)	Channel letter type building-mounted signs may be internally illuminated.
396		(2)	Dimensional letter type building-mounted signs may not be illuminated.
397 398 399 400 401 402		(3)	Each establishment is limited to one building-mounted sign per building façade with a public entrance and each building-mounted sign may contain only one logo. Buildings with more than 10,000 square feet but less than 25,000 square feet in total gross floor area may have up to two building-mounted signs on the front façade. Buildings with more than 25,000 square feet in total gross floor area may have up to three building-mounted signs on the front façade.
403 404 405		(4)	The width of each building-mounted sign may not exceed 75 percent of the linear width of the front facade of the premises structure. For multi-tenant buildings this shall be calculated based on the width of the façade for the individual tenant space.
406 407 408		(5)	For premises with less than 25,000 square feet in gross floor area, the total surface area of the building-mounted sign, including any logo, may not exceed 60 square feet in area.
409 410		(6)	For premises with more than 25,000 square feet, the total surface area of the building- mounted sign, including any logo, may not exceed 80 square feet.
411 412 413	(f)	guio	<i>heral standards for signs on office, hospital, church, or government building.</i> General delines and restrictions for building-mounted signs on an office building, hospital ding, church building or government building are as follows:
414		(1)	Only dimensional letter type building-mounted signs are allowed.
415		(2)	Each building-mounted sign may contain only one logo.
416		(3)	Building-mounted signs may not be illuminated.
417 418		(4)	Total surface area of each building-mounted sign, including any logo, may not exceed 60 square feet in area.

- (5) Each building-mounted sign may contain either one or two lines of horizontal lettering,
   which will not exceed 30 inches in overall height. The content of the display text is
   limited to the building name or the establishment names.
- (6) Buildings with less than 10,000 square feet may have one building-mounted sign.
  Buildings with more than 10,000 square feet but less than 25,000 square feet in total
  gross floor area may have up to two building-mounted signs. Buildings with more than
  25,000 square feet in total gross floor area may have up to three building-mounted
  signs.
- (7) The width of each building-mounted sign may not exceed 75 percent of the linearwidth of the front facade of the premises structure.

### 429 Sec. 24-92. Secondary signs.

430 (a) *Secondary sign table*.

Secondary Sign Type	Commercial <u>&amp;</u> <u>Office</u> Building	Office Building	Hospital, Church or Government Building	Residential
Awning sign	Yes	Not permitted	Not permitted	Not permitted
Projecting sign	Yes	Not permitted	Not permitted	Not permitted
Wayfinding sign	Yes	Yes	Yes	Not permitted

431

- 432 Table legend:
- "Yes" indicates this sign type is allowable under the conditions outlined below.
- "Not permitted" indicates this sign type is not allowed.
- (b) Awning signs. Awning signs must be designed and constructed in accordance with thefollowing standards:
- 437 (1) *Materials and construction*. Awning signs must:
- a. Have a support structure that is constructed of noncorrosive metal, including, butnot limited to, the bolts, mounting brackets, and frame.
- b. Be made of low sheen, opaque canvas fabric.
- 441 c. Contain white silk-screened display text, which is located on the sign band area of 442 the canvas fabric only.
- 443d.Not contain display text that exceeds ten square feet in total surface area of each444awning sign.
- 445 (2) *Number of signs permitted*. Each establishment may have one awning sign.
- (c) *Projecting signs*. Projecting signs must be designed and constructed in accordance with the
   following standards:
- 448 (1) *Materials and construction*. Projecting signs must:

449 450			a.	Be constructed of durable noncorrosive materials, and, if painted, must be painted using two-stage automotive acrylic paint.
451 452			b.	Be mounted so that there is at least eight feet of clearance between the bottom of the projecting sign and the natural grade.
453			c.	Project no more than four linear feet from the building facade.
454 455			d.	Have ultraviolet light-resistant vinyl overlay faces that are designed to resist fading for five years, if such vinyl materials are used in the projecting sign.
456		(2)	Nun	nber of signs permitted, dimensions and contents.
457 458			a.	Total surface area of the projecting sign face may not exceed six square feet in area.
459			b.	Each establishment may have only one projecting sign.
460 461			c.	Display text is limited to the name, logo, crest, or insignia of the business or organization.
462			<u>d.</u>	Projecting signs may be illuminated using internal lighting that is white in color.
463 464	(d)		0	ing signs. Wayfinding signs must be designed and constructed in accordance with wing standards:
465		(1)	Mat	erials and construction. Wayfinding signs must:
466 467			a.	Be constructed of noncorrosive metal, including, but not limited to, bolts, mounting brackets and posts and sign faces.
468			b.	Be mounted so that there are no more than two exposed posts.
469			c.	Be painted with two-stage automotive acrylic paint.
470 471			d.	Contain directional display graphics that are made of ultraviolet light-resistant vinyl overlay faces designed to resist fading for five years.
472		(2)	Dim	ensions and maximum height.
473 474			a.	The total surface area of a wayfinding sign face may not exceed two square feet in area.
475 476			b.	Wayfinding signs may not exceed six feet in height above the highest point in the natural grade immediately adjacent to the base of the sign.

### 477 Sec. 24-93. Temporary signs allowed with prior approval.

478 (a) *Temporary sign with prior approval table.* 

Temporary Sign Type Requiring Prior Approval	Commercial <u>&amp;</u> <u>Office</u> Building	Office Building	Hospital, Church or Government Building	Residential
Commercial real estate sign	Yes	Yes	Yes	Not applicable
Banner	Yes	Yes	Yes	Not permitted

479	
480	Table legend:
481	"Yes" indicates this sign type is allowable under the conditions outlined below.
482	"Not permitted" indicates this sign type is not allowed.
483 484	(b) <i>Standards</i> . The temporary signs described below are allowable, but require prior approval of the building official:
485 486 487 488 489	(1) <i>Commercial real estate sign</i> . One commercial real estate sign may be located on the premises being held for sale, lease or rent. A commercial real estate sign may not be displayed for longer than six months. Commercial real estate signs may not exceed ten square feet in surface area. Commercial real estate signs must be at least ten feet from the public right-of-way.
490 491 492	(2) Banners. One banner is permitted at a time per establishment. No banner may be displayed for longer than 30 days from the date it is first displayed. No more than three banners may be displayed per establishment per calendar year. The surface area of the

banner may not exceed 32 square feet.

#### 494 Sec. 24-94. Temporary signs allowed without prior approval.

495 (a) *Temporary sign table*.

Type of Sign	Commercial <u>&amp;</u> <u>Office</u> Building	Office Building	Hospital, Church or Government Building	Residential
Residential real estate sign	Not applicable	Not applicable	Not applicable	Yes
Directional real estate sign	Yes	Yes	Yes	Yes
Contractor sign	Yes	Yes	Yes	Yes
Store window sign	Yes	Not permitted	Not permitted	Not permitted
<u>A-frame sign</u>	Yes		Not permitted	Not permitted

496

- 497 Table legend:
- <sup>498</sup> "Yes" indicates this sign type is allowable under the conditions outlined below.
- 499 "Not permitted" indicates this sign type is not allowed.
- (b) *Standards*. The temporary signs described below are allowed without prior approval
   provided such temporary sign meets the requirements specified below:
- (1) *Residential real estate sign*. One residential real estate sign may be located on the
   premises being held for sale, lease or rent. A residential real estate sign may be
   displayed only while the premises are for sale, lease or rent. Residential real estate
   signs may not exceed five square feet in total surface area. Residential real estate signs

506 507 508		must be at least ten feet from the public right-of-way unless, due to unusual circumstances created by the premises configuration, frontage, size or slope, the ten-foot setback would create a hardship.
509 510 511	(2)	<i>Directional real estate sign</i> . One directional real estate sign may be located within the public right-of-way or on private property adjoining the public right-of-way in a residential zoning district, provided that the following conditions are satisfied:
512 513		a. The directional real estate sign does not exceed three feet in height above natural grade;
514 515		b. The directional sign is installed and removed (before 8:00 p.m.) on the day of the event that it is advertising; and
516 517 518		c. The owner of the directional real estate sign has obtained the prior consent of the owner of the private property or private property adjacent to the public right-of-way on which the directional real estate sign will be located.
519 520 521 522 523 524	(3)	<i>Contractor sign.</i> One contractor sign will be allowed on the premises being improved. Contractor signs in a residential zoning district may not exceed five square feet in surface area. Contractor signs in nonresidential zoning districts may not exceed ten square feet in surface area per contractor or subcontractor, and must be at least ten feet from the public right-of-way, <u>unless affixed to temporary security/jobsite fencing being</u> <u>used in conjunction with the improvements</u> . The contractor sign must be removed
525 526 527 528 529 530	<u>(4)</u>	immediately after the improvements on the premises are completed. Store window signs. An establishment may have store window signs that shall not exceed a total combined area of 12 square feet per establishment. An establishment where the business is at an intersection of two roadways and has windows on different sides of the building adjacent to the roadways, may have store window signs that shall not exceed 24 square feet.
531 532 533 534 535 536 537 538	<u>(5)</u>	A-frame sign. One A-frame sign will be allowed per establishment. The A-frame sign may not exceed five square feet per sign face, with a maximum of 2 sign faces which shall be parallel to each other (back-to-back). The A-frame sign shall not exceed three and one-half feet in height. A-frame signs may only be displayed during hours the establishment is open for business and must be taken down and stored inside the establishment when the establishment is closed. A-frame signs may not be placed within the public right-of-way, but may be placed on private sidewalks so long as it does not impeded pedestrian traffic or ADA accessibility.
539	Sec. 24-9	95. Signs in governmental or institutional (GI) district or park (P) district.
540 541		rches and hospitals are considered single establishments and the regulations are the e as for a single establishment in a professional and business office commercial district

- (C-1) and a business district (C-2) in this article. Upon request, the city council may
  approve additional signs with a favorable vote of at least four councilmembers after a public
  hearing.
- (b) Signs on local, state, or federal government property require approval from the city council
   with a favorable vote of at least four councilmembers after a public hearing.

- 547 (c) Signs on the premises of a public or private park require approval from the city council with
   a favorable vote of at least four councilmembers after a public hearing.
- 549 Secs. 24-96—24-118. Reserved.
- 550 DIVISION 4. VARIANCES
- 551 Sec. 24-119. Purpose; limitations.

(a) In order to lessen practical difficulties and prevent unnecessary physical hardships,
variances from the regulations may be granted. A practical difficulty or unnecessary
physical hardship may result from the size, shape, or dimensions of a structure, or the
location of the structure, from topographic or physical conditions on the site or in the
immediate vicinity, or from other physical limitations, street locations, or traffic conditions
in the immediate vicinity. Cost or inconvenience to the applicant of strict or literal
compliance with a regulation shall not be a reason for granting a variance.

(b) With respect to signs which are subject to regulation under V.T.C.A., Transportation Code
ch. 391 and state department of highways and public transportation regulations, no variance
shall be granted from spacing, size and lighting requirements when such would result in less
stringent regulation than that provided for under those regulations.

563 Sec. 24-120. Application.

564 Application for a variance shall be made upon a form provided by the city. The variance 565 application shall include the application for a sign permit and shall also state the applicant's 566 reasons for requesting variance in accordance with the criteria set forth in this article.

567 Sec. 24-121. Fee.

The fee for a variance shall be as provided in the city fee schedule. The fee shall be paid at the time of application and shall not be refundable.

570 Sec. 24-122. Hearing.

571 Upon receipt of a variance application, the city council shall hold a public hearing prior to 572 the approval or disapproval of the requested variance.

### 573 Sec. 24-123. Action on application.

Within 20 days of the closing of a hearing on a variance application, the city council shall act on the application. The council may approve the application as submitted, may approve the application subject to such modifications or conditions as it deems necessary to accomplish the purpose of this article, or the council may deny the application. A variance may be revocable or may be granted for a limited time period.

579 Sec. 24-124. Criteria for approval.

580 Before the city council acts on a variance application, the applicant must prove hardship, 581 and the council must find that:

582 583 584 585 586 587	(1)	There are special circumstances or conditions applying to the land, buildings, topography, vegetation, sign structures or other matters on adjacent lots or within the adjacent right-of-way, which would substantially restrict the effectiveness of the sign in question; provided, however, that such special circumstances or conditions are unique to the particular business or enterprise to which the applicant desires to draw attention, and do not apply generally to all businesses or enterprises;
588 589	(2)	That such special circumstances were not created by the applicant or anyone in privy to the applicant;
590 591 592	(3)	That the granting of the variance will be in general harmony with the purposes of this article, and will not be materially detrimental to the persons residing or working in the vicinity, to adjacent property, to the neighborhood, or to the public welfare in general;
593 594	(4)	The variance applied for does not depart from the provisions of this article any more than is required to identify the applicant's business or use;
595 596	(5)	Such other factors and criteria as the council deems applicable to the proposed variance.
597		
598	{Amend i	references to C-1 & C-2 in Sec.101-94.c Site plan requirements}
599	Sec.101-9	94. Site plan requirements.
600 601 602 603 604 605	distri plan by the	e proposed project is within the <u>commercial district (C)</u> professional and business office et (C-1), business district (C-2) or planned unit development district (PUD), the site must be accompanied by a traffic impact analysis prepared by a professional approved e city, indicating the impact of the project on existing traffic conditions and information e potential congestion caused by ingress and egress.
606 607	• •	and replacement of Sec.101-248 Nonconformity arising from dedication of right-of-way ave Road}
608 609	Sec.101-2	248. <u>Reserved Nonconformity arising from dedication of right-of-way for Bee Cave</u> <del>Road</del> .
610 611 612 613	exis vol	<i>tinuation of existing use, structure, or lot.</i> A lawful use, building, structure, or lot sting prior to a dedication of right-of-way that is rendered nonconforming due to a untary dedication of right-of-way for Bee Cave Road may be continued after the ication as if the dedication had not occurred.
614 615 616 617 618	<del>prei</del> app <del>rigl</del>	pletion of approved development. A proposed use, building, structure, or lot for which a liminary plat, building permit, site plan, certificate of occupancy or other similar lication for development approval was approved prior to a voluntary dedication of at-of-way for Bee Cave Road may be completed in accordance with the approved plan application as if the dedication had not occurred.

619 620 621	<del>(c)</del>	-Calculation of impervious cover. If a property owner voluntarily dedicates right-of-way for Bee Cave Road, the property owner will be entitled to calculate impervious cover based upon the property owned prior to the dedication, as if the dedication had not occurred.
622 623 624 625 626 627 628	<del>(d)</del> -	Adjustment of setbacks, parking requirements, etc. If a property owner voluntarily dedicates right of way for Bee Cave Road, the property owner will be entitled to reduced setbacks and reduced parking requirements and other adjustments approved by the city council in order, to the extent possible, to place the property owner in the same position as if the dedication had not occurred. These reduced setbacks, parking requirements and other adjustments may be approved by the city council upon a finding that they are necessary in order to place the property owner in the same position as if the dedication had not occurred.
629 630 631 632 633 634	<del>(e)</del>	<i>Repair or reconstruction.</i> If a building or structure rendered nonconforming due to voluntary dedication of right-of-way for Bee Cave Road is destroyed by fire or other means, the owner may repair or reconstruct the building or structure regardless of the extent of the damage, but may not increase the degree of nonconformity beyond that existing immediately prior to the destruction. The owner must obtain a building permit before initiating repair or reconstruction.
635 636 637	<del>(f)</del>	<i>Conflicting regulations</i> . In the event of a conflict between this section and any other provision of chapters 105, 107 or this chapter, this section will control to the extent of the conflict.
638 639 640	<del>(g)</del> -	<i>Applicability</i> . This section will only apply to right of way necessary for the widening of Bee Cave Road (RM 2244) and which is accepted by the city and the state department of transportation.
641		
642	{Add	lition of required engineer certification of stormwater compliance to Sec.103-206 Permit}

### 643 Sec.103-206 Permit

(a) When a permit is required pursuant to this article, an applicant's design engineer shall 644 prepare and seal and submit with an application for a permit construction drawings in 645 compliance with all applicable regulations of this article and accepted engineering practices. 646 Only one building permit shall be necessary for construction of all proposed improvements. 647 If no building permit is otherwise required for other improvements, a building permit 648 applicable only to proposed drainage facilities must be obtained. For developments 649 requiring drainage facilities, construction plans and all associated documents shall be 650 provided to the city and shall conform to the requirements of this article. Drainage facilities 651 located on private property shall be maintained by the property owner. Construction or 652 installation of facilities required by this article or by any building permit issued pursuant to 653 this article shall constitute a condition to the issuance of the building permit and a condition 654 to lawful occupancy of improvements that are the subject of such required facilities. An 655 owner is responsible to provide notice of all maintenance requirements to subsequent 656 purchasers of any part of the affected property. 657

(b) Alternative methods of design of drainage facilities may be considered where performance
 is demonstrated through sound engineering practices to meet the performance requirements
 of this article. If any condition requiring some additional measure of protection is identified

661 662		as necessary to conform to the purpose identified in section 103-199, the applicant's engineer shall make provision therefor in the design of the development.
663 664 665	(c)	Accepted principles of surface drainage engineering and information obtainable from professionally recognized sources of hydrology, hydraulics and water resources may be considered in the application of the regulations provided in this article.
666 667 668 669 670	<u>(d)</u>	Prior to the issuance of a Certificate of Occupancy in the C, H, and GI districts, the applicant shall submit a letter of certification from a registered professional engineer stating that the site as built meets all impervious cover requirements, stormwater management and water quality requirements, and impervious cover incentives from Sec. 107-115, as applicable, and is constructed in accordance with the approved permit.
671 672	{Am	endments to Chapter 107 Zoning, Article I. In General, Sec.107-3. Definitions}
673	,	107-3. Definitions.
674 675		The following words, terms and phrases, when used in this chapter, shall have the meanings ibed to them in this section, except where the context clearly indicates a different meaning:
676 677	offic	Commercial district means a the Commercial District (C) C-1 (professional and business ce) zoning district or C-2 (business) zoning district.
678		
679 680		endments to Chapter 107 Zoning, Article II. District Regulations, Division 1.Generally, ion 107-25 Districts designated.}
681	Sec.	107-25. Districts designated.
682	(a)	The city is hereby divided into the following zoning districts:
683		(1) Residential District (R);
684		(2) Professional and Business Office District (C-1)Commercial District (C);
685		(3) Business District (C-2);
686		(3)(4)—Park District (P); and
687		(4)(5) Governmental and Institutional District (GI)-;
688		(5)(6) Hospital District (H)-; and
689		(6)(7) Planned Unit Development District (PUD).
690 691 692 693 694 695	(b)	These zoning districts are of such shape and area as <u>shown on the City's official zoning</u> <u>map, and</u> have been deemed best suited to carry out the purposes of V.T.C.A., Local Government Code ch. 211. Within such districts, this article hereby regulates and restricts the construction, alteration and use of buildings and structures, and the use of land, as herein set forth. While the regulations applicable in each of the districts differ, all such regulations are uniform in each district.
696	(c)	Any portion of land within the city not specifically zoned C-1, C-2, P, GI, H, or PUD is

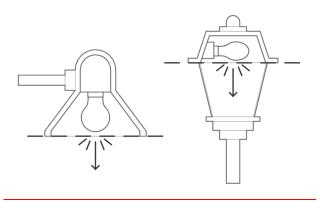
697 hereby expressly zoned R.

698 699	{Amendments to Chapter 107 Zoning, Article II. District Regulations, Division 1.Generally,
700	Section 107-36 Driveways.}
701	Sec. 107-36. Driveways.
702 703 704 705	(a) <u>Driveways in the zoning districts other than C district.</u> Each driveway shall be located at least five feet from a side lot line and ten feet from a rear lot line. Each driveway shall be permanently hard-topped with a durable surface and shall be designed and constructed in a manner that will permit ingress and egress of motor vehicles.
706	(b) <u>Driveways in C district.</u>
707 708 709	<ol> <li>Each driveway shall be permanently hard-topped with a durable surface and shall be designed and constructed in a manner that will permit ingress and egress of motor vehicles.</li> </ol>
710 711	(2) <u>Driveways shall be no wider than 25 feet for a single drive and 40 feet for a divided</u> <u>drive, as measured at the lot line.</u>
712 713 714	(3) <u>Driveways taking access from Bee Cave Road shall be spaced no less than 200 feet at the lot line from any other driveway and no less than 100 feet from the right-of-way of intersecting streets.</u>
715 716 717 718	<ul> <li>(4) <u>Shared and cross access</u>. Notwithstanding any other provisions of the city, unless otherwise approved by the City, to reduce the number of curb cuts and access driveways, the dedication of joint-use, private access driveway easements, and cross-lot access easements shall be required for all commercial development.</li> </ul>
719 720 721 722	a. <u>To facilitate access management and internal circulation, common access and cross</u> access easements are required between and across adjacent lots zoned commercial fronting on Bee Cave Road unless the city administrator or his/her designee authorizes an exemption due to site constraints.
723 724	b. <u>The use of common driveways shall require the dedication of a joint-use public or</u> private access easement on each affected property.
725 726 727	c. <u>Properties which do not share a common driveway straddling a lot line shall provide</u> cross access easements to facilitate the flow of traffic between adjacent properties. Cross access shall begin at a driveway and extend side to side to adjacent properties.
728 729 730 731 732 733 734	<ul> <li>d. The easement dedication shall be provided on the final plat when a public easement is used. Alternatively, a private access easement for access via neighboring property, approved by the city administrator or his/her designee, may be filed by separate instrument in the county deed records with a copy forwarded to the city. When a private access easement is used, it shall be filed in the county deed records prior to recordation of the final plat or prior to issuance of a certificate of occupancy, whichever comes first.</li> </ul>
735 736	e. <u>The plat or easement instrument shall state that the easement shall be maintained by</u> <u>the property owner or a property owner's association.</u>

- f. The easement shall encompass the entire width of the planned driveway and drive aisles.
- 739
- 740 {Amendments to Chapter 107 Zoning, Article II. District Regulations, Division 1. Generally,
- 741 creating Section 107-39 Lighting requirements.}

### 742 Sec. 107-39. Lighting requirements.

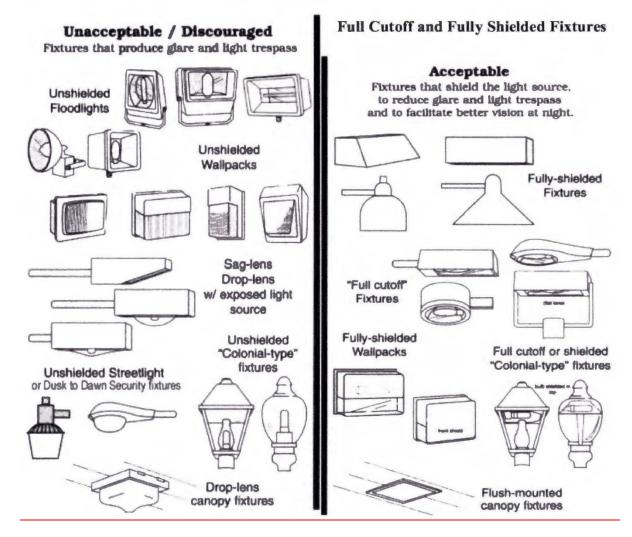
- 743 (a) *Definitions:* As used herein:
- (i) "Shielded" means "installed in such a manner that all light emitted by the fixture, either
- 745 <u>directly from the bulb or a diffusing element, or indirectly by reflection or refraction from</u>
- 746 any part of the fixture, is projected below the horizontal plane immediately beneath the
   747 fixture's lowest light-emitting part."



748

- 749 In Figure A (below), the lights on the left are nonconforming. Those on the right can be used in
- most cases. However, the mounting height and proximity to the property line may cause them
- to need additional shielding to prevent the luminous elements from being visible from any
- 752 <u>other property.</u>

#### **UNSHIELDED FIXTURES**



753

754

(ii) "Footcandle" as used herein shall mean: The illuminance produced on a surface one foot from a uniform point source of one candela and equal to one lumen per square foot. 755

- 756
- (b) *Applicability*. 757

758	(1) The regulations contained in this section are applicable to outdoor lighting fixtures
759	installed on structures within the non-residential zoning districts of the City.

(2) All outdoor lighting fixtures existing and legally installed and operating before the 760 effective date of this section, or installed pursuant to a permit approved prior to the 761 effective date of this Section, shall be brought into conformance with this Section upon 762 the earlier of: (1) an application for a site plan or building permit for construction of a 763 new building or modification of 50% or more of an existing structure; or (2) replacement 764 or modification of an existing non-conforming fixture. 765

766	(3) <u>This section does not apply to interior lighting; however, overly bright lighting emitted</u> from a structure will be subject to this section if it is determined by the City
767 768	Administrator or his/her designee that it creates a nuisance or a potential safety hazard.
769	
770	(c) <i>Exemptions</i> . The following are exempt from the provisions of this section:
771	(1) publicly maintained traffic control devices;
772	(2) street lights installed prior to the effective date of this section;
773	(3) temporary emergency lighting (fire, police, repair crews);
774 775	(4) <u>lighting fixtures and illumination requirements imposed by TxDOT within TxDOT</u> <u>rights-of-way (ROW);</u>
776	(5) moving vehicle lights;
777 778	<ul> <li>(6) <u>navigation lights (aircraft warning beacons on water towers and wireless transmission</u> <u>facilities) required by State or Federal law;</u></li> </ul>
779	(7) signs and associated lighting that conform to the city's sign regulations in Chapter 24;
780	(8) seasonal decorations with lights in place no longer than sixty (60) days; and
781 782	(9) <u>other temporary uses approved by the City Council (festivals, carnivals, fairs, night-time construction);</u>
783	
784 785	(d) <u>General Standards</u> . The following standards shall apply to all outdoor lighting installed after the effective date of this section:
786 787 788	<ol> <li>Lighting must be shielded and aimed downward so as to ensure that the illumination is only pointing downward onto the ground surface or into the building. No outdoor lighting fixture shall permit light to shine off the property on which it is installed.</li> </ol>
789 790 791	(2) <u>The source of the light (the light bulb, light emitting diode, or any other light emitting device)</u> , a refractive or non-refractive lens cover, or reflector shall not be visible in a direct line of sight from any other property or public right-of-way.
792	(3) Lighting must have a color temperature of no more than 3000 Kelvins (K).
793 794 795 796 797 798	<ul> <li>(4) For properties other than automotive service stations, the maximum allowable intensity of lighting shall be 0.25 footcandle measured at the lot line. For automotive service stations and other fueling facilities, the maximum allowable intensity shall not exceed 10.0 footcandle in the area surrounding pump islands, canopy lighting shall be recessed into the canopy, and neither canopy lighting nor overhead lighting shall trespass onto any other property.</li> </ul>
799 800 801 802	(5) Any lighting to illuminate parking lots, buildings, or other structures shall not exceed the height of such buildings or structures, if attached thereto, or, if pole-mounted, a height of 24 feet. All lighting shall be installed in a manner which directs or shields the light away from nearby dwellings.

803	(6) Outdoor lighting shall be designed to provide the minimum lighting necessary to ensure
804	adequate safety, night vision, and comfort, and not create or cause excessive glare onto
805	adjacent properties or public street rights-of-way.
806 807 808 809 810 811 812 813 814	(7) Outdoor uplighting is prohibited except in cases where the fixture is shielded by a roof overhang or similar structural shield and a licensed architect or engineer has stamped a prepared lighting plan that ensures that the light fixtures will not cause light to extend beyond the structural shield. For spotlights and floodlights mounted overhead on poles and used for area lighting, the axis of illumination shall be adjusted to an angle not more than 20 degrees from the vertical line between the fixture and the ground. For spotlights and floodlights mounted at or near ground level and used to light a building, or other structure, the axis of illumination shall be adjusted to minimize the amount of light escaping above, below, and to the sides of the illuminated object.
815	(8) <u>The aggregate total of outdoor lighting on any property shall not exceed 25,000 lumens</u>
816	per acre or equivalent thereof for lots of less than an acre.
817	(9) For any location or structure not specified in paragraphs (1) through (8) above, the
818	Building Official shall set acceptable levels of illuminance upon request based on
819	guidelines established by the Illuminating Engineering Society of North America
820	(IESNA).
821	(10) <u>No light or illumination that flashes, moves, scrolls rotates, scintillates, blinks, flickers,</u>
822	varies in intensity or color, or uses intermittent electrical pulsations is permitted.
823 824 825 826	(e) <i>Submittals</i> . Applications for all building permits for new construction or redevelopment, including the installation of outdoor lighting fixtures, shall provide proof of compliance with this section. The submittal shall contain the following information as part of the permit application:
827	(1) <u>plans indicating the location, type, and height of lighting fixtures including both building</u>
828	<u>mounted and ground mounted fixtures;</u>
829	(2) <u>a description of the lighting fixtures, including lamps, poles or other supports and</u>
830	shielding devices, which may be provided as catalog illustrations from the manufacturer;
831 832	(3) <u>photometric data, which may be furnished by the manufacturer, showing the angle of light emission;</u>
833	(4) detailed site lighting plan illustrating the footcandle power measured throughout the site;
834	(5) <u>a certification by an engineer registered in the state as conforming to applicable</u>
835	requirements of this code, and
836	(6) <u>additional information as may be required by the Building Official in order to determine</u>
837	<u>compliance with this section.</u>
838 839 840 841 842	(f) <u>Enforcement</u> . The city shall have the power to administer and enforce the provisions of this Section, as provided in this code. Any violation of this Section is hereby declared to be a nuisance. A civil penalty of up to \$2,000 for each day a violation occurs may be assessed when it is shown that the defendant was actually notified of the provisions of this article and after receiving notice failed to take action necessary for compliance with this article.

### 843 Section 107-<u>3940</u> – 107-66. - Reserved

844

- *Amendments to Chapter 107 Zoning, Article II. District Regulations, Division 3. Commercial District (C)*
- 847 DIVISION 3. <u>COMMERCIAL DISTRICT (C)</u>C-1 AND C-2 ZONING DISTRICTS

#### 848 Sec. 107-102. <u>Purpose and applicability</u>. Applicability.

- 849 (a) *Purpose*. The Commercial District (C) is intended to provide suitable areas for the
   850 development of non-residential uses which offer a wide variety of retail and service
   851 establishments that are generally oriented toward serving the overall needs of the entire
   852 community.
- 853 (b) <u>Applicability</u>. The regulations set forth in this division shall apply to land, buildings and
- 854 structures located in the <u>Commercial District (C)</u>. professional and business office district (C-
- 855 1) or the business district (C-2).
- 856 Sec. 107-103. Maximum height of buildings/structures.
- No portion of any A building or structure or portion thereof within 300 feet of a residential 857 (a) district shall not exceed 30 feet in height and shall not exceed or two stories. and no portion 858 of any Any other building or structure or portion there of shall not exceed 35-45 feet in 859 height and shall not exceed or two three stories (except as allowed in subsections (b) and (c) 860 of this section). No parking structure shall be higher than the original native ground surface 861 except as may be approved by the City Council pursuant to Section 107-38., and all All 862 buildings or structures must be of pitched-type construction (hip or gable-type roofs with a 863 minimum pitch of 3:12). 864
- (b) A building or structure other than a personal wireless telephone service facility (commonly
   known as a cell phone tower or facility) may be three stories, provided that it satisfies all of
   the following conditions:
- 868 (1) It does not exceed 40 feet in height;
- 869 (2) It is located at least 150 feet from any lot in a residential district;
- 870 (3)(1) It is located on a lot or contiguous lots under common or affiliated ownership at
   871 least ten acres in size;
- 872 (4)(2) It is located on property that was the subject of an application for a preliminary
   873 plat filed after September 1, 1997, and before March 16, 2000;
- 874 (5)(3) That preliminary plat did not expire during that time nor was a final plat recorded
   875 for the property during that time; and
- 876 (6)(4) Any final plat includes all public facilities identified on the preliminary plat and
   877 the final plat is processed or the public facilities are dedicated to the city by July 31,
   878 2000.

879 880 881 882 883	<del>(c)<u>(</u>]</del>	issu the s	personal wireless telephone service facility for which a special use permit has been ed may be up to five feet in elevation above the highest point of any building located on same lot, if the lot has frontage on Bee Caves Road. The personal wireless telephone ice facility must be located at a distance not less than 150 feet from any lot in a lential district if it:
884		(1)	Is freestanding and not attached to a building having an independent use; or
885		(2)	Has an elevation higher than the highest point of any building located on the same lot.
886	Sec.	107	104. Minimum lot size.
887		Eac	n lot shall be at least 15,000 square feet in area.
888	Sec.	107	105. Minimum floor area.
889 890	(a)		ept as provided under subsection (b) of this section, each building shall be at least 1,800 are feet in area.
891 892	(b)	-	arate commercial buildings of at least 800 square feet may be constructed on a lot of one or larger size upon approval by the city council of the development plans for the lot.
893	Sec.	107	106. Development plan approval for commercial buildings.
894 895 896	(a)	the	n application for approval of development plans for commercial buildings shall include following information, prepared and sealed where applicable by a registered essional engineer or registered professional land surveyor:
897 898		(1)	Date, scale, north point, title, name of the owner of the property and the name of the person preparing the plans;
899 900		(2)	A legal description of the lot, including a deed reference, a plat reference and, where applicable, a metes and bounds description;
901 902 903 904 905 906 907 908		(3)	Drainage plan: The development drainage plan will ensure that for the two-, ten-, 25-, and 100-year frequency storm events, the stormwater runoff peak flow rates shall not be increased above the pre-developed condition and shall not cause increased inundation of any building or roadway surface. The drainage plan shall include, as a minimum: determination of stormwater flows will be according to the drainage criteria manual. Any applicant seeking an increase to impervious cover limits under Section 107-115 shall submit the documentation as required by that section to demonstrate compliance with the requirements of that section.
909 910		(4)	A topographical survey of the site on two-foot vertical contours showing the centerlines of existing watercourses;
911		(5)	A comprehensive grading plan shall be included with the development plan.
912 913			a. The grading plan shall be designed to ensure all lots will adequately drain upon completion of the development improvements.
914 915			b. The engineer will set the elevation of lot corners in conjunction with preparation of the drainage plan. Lot corner elevations shall be shown on the grading plan.

916 917 918 919 920 921 922		c. All lots shall be graded from rear to front at which point the drainage shall be intercepted by the street. Alternate grading schemes may be utilized if it can be demonstrated by generally accepted engineering practices that grading from rear to front would be detrimental to trees or other natural features; or it would be prohibitive according to generally accepted engineering practice because of the existing topography because of excessive cuts and fills, or future lot development (i.e. commercial, industrial or multifamily lots).
923 924 925 926 927		d. All lots shall be graded at a minimum of one percent. Grading of lots with existing slopes of one percent or greater will not be required provided the conditions under subsection (5)c of this section have been satisfied and it is demonstrated by generally accepted engineering practice that there are no existing or proposed features that will prevent the lots from adequately draining.
928 929 930 931 932		e. Unless otherwise demonstrated by generally accepted engineering practice, surface swales shall be designed and provided along lot lines when more than two lots will be contributing to stormwater runoff at any given point. Side slopes for swales shall not exceed 3:1 (horizontal:vertical) unless otherwise accepted by the city engineer.
933 934		f. Minimum finished floor slab elevations shall be shown for all lots. Such elevations shall be a minimum of two feet above the ultimate 100-year floodplain.
935 936		g. Fills shall be placed in maximum 12-inch lifts and adequately compacted. The permit applicant shall be responsible for determining any special fill requirements.
937 938 939 940 941		<ul> <li>Following final grading, all exposed areas shall be permanently stabilized.</li> <li>Earthen areas shall be seeded or sodded and erosion controls shall remain in place until grass growth reaches 1½ inches, is of a density where it can be reasonably expected to be self-sustaining and there are no bare areas in excess of ten square feet.</li> </ul>
942 943	(6)	The location and type of proposed drainage features, drainage systems, detention ponds and filtration ponds;
944 945 946 947 948 949 950 951 952 953 954 955 956 957	(7)	Erosion control: brush berms, silt fences, sedimentation basins, stabilized construction entrances/exits and similar recognized techniques shall be employed during and after construction to prevent point source sedimentation loading of downstream facilities. Such installations shall be in accordance with the approved engineered erosion control plan required by the approved development plan. Additional measures may be required during and after construction if, in the opinion of the city engineer, they are warranted. All disturbed and exposed areas due to construction shall be permanently stabilized. All such areas shall be dressed with topsoil and vegetated by seeding or sodding as appropriate. Where the city engineer determines that future maintenance is materially impaired or erosion is a distinct possibility, the developer shall be required to use concrete or similar permanent cover in lieu of vegetation. Erosion control matting (either pre-seeded or seeded after placement) may also be required if the city engineer determines that such protection of slopes is required to ensure that seeding or soil will not wash off of slopes;

958 959	(8)	) The shape, size, location, height and floor area of all existing and proposed buildings and structures;
960 961	(9)	) The location and size of existing and proposed streets, private <u>or shared</u> drives, driveways and parking spaces; and
962	(1	0) The size and location of all existing and proposed public and private utilities.
963 964	<u>(1</u>	1) Any impervious cover and design features as proposed under Sections 107-115 and <u>107-116.</u>
965 966 967	<u>of</u>	ich application for approval of development plans shall first be submitted to the <u>building</u> <u>ficial commission</u> , and shall be subject to all of the notice, hearing and other procedures ovided under this article for proposed changes in zoning.
968	Sec. 10	7-107. Reserved.
969	Sec. 10	7-108. Minimum setbacks.
970	(a)	No building may be closer than 75 feet from any area within a residential district.
971	(b)	No building may be closer than 20 feet from any public street or right-of-way.
972	(c)	Notwithstanding subsection (b),
973		i. No building may be closer than 30 feet from Rollingwood Drive.
974 975 976 977		ii. <u>A building may be closer than 20 feet, but no closer than 5 feet, from a property line adjacent to Bee Cave Road if the property owner has been approved to implement a landscape plan in conformance with Sections 107-116(d).</u>
978 979	(d)	As necessary to implement this chapter, the building official may designate the front or side lot lines.
980 981	<del>(a)</del>	- No building may be located closer than 20 feet from the front lot line nor closer than 30 feet from the rear lot line.
982	<del>(b)</del>	There is no setback requirement with respect to side lot lines.
983 984	<del>(c)</del>	No building may be constructed or extended into an area that is closer than 100 feet from any lot line of a lot within a residential district.
985 986	<del>(d)</del>	If there is a question as to which lot line is the front lot line, the building official shall designate the front lot line.
987		
988		
989	Sec. 10	7-109. Buffers between abutting commercial and residential lots.
990 991		<u>addition to the setback provided for in Section 107-108, Aany lot in the Commercial</u> <u>trict (C) a commercial district which that</u> abuts a lot in a residential district shall be

developed in accordance with the following requirements:

993 994 995 996 997 998 999 1000 1001 1002 1003 1004 1005 1006	(1) A 10075-foot greenbelt, measured horizontally, shall be provided between the boundary of a residential district and the impervious cover, including parking and buildings, on every lot located in the Commercial District (C) a professional and business office district (C-1) or a business district (C-2). Vegetation within Tthe 10075-foot greenbelt shall be left in its undisturbed natural state or shall be landscaped as required by the city council. Clear cutting of native vegetation is prohibited within the 75-foot greenbelt. Notwithstanding anything contained herein to the contrary, the building official will, upon application by the owner thereof, issue a permit for repair, remodeling or reconstruction of the building or structure and its related parking, provided that the use (as defined in the zoning ordinance) of such building or structure will not be changed and the repair, remodeling or reconstruction conforms with the construction materials standards set forth in section 107-107. A nonconforming building or structure and its related parking may not be enlarged or otherwise altered in a manner that increases the square footage of the building or structure or the square footage of the building or
1000	square rootage of the building of structure of the square rootage of the building of structure's parking or the extent of their nonconformity.
1008 1009 1010 1011 1012 1013 1014	(2) In areas where the natural vegetation, terrain and other features do not provide a visual screen between a lot in a commercial district and an abutting lot in a residential district, landscaping shall be planted and maintained in accordance with the following specifications: terrain and other features do not provide a visual screen between a lot in a commercial district and an abutting lot in a residential district, screening shall be provided by a cedar or redwood privacy fence at least eight feet high, with its smooth side facing the residential lot. If the building official determines that the privacy afforded by such fencing does not meet the minimum reasonable expectations of a
1015 1016 1017 1018	typical residential occupant, he may then require, in addition to the privacy fencing, that landscaping be planted and maintained in accordance with specifications prescribed by the city council.
1019 1020	a. A minimum of one native species shade tree shall be planted for each 25 linear feet of landscape buffer.
1021 1022 1023	b. <u>A minimum of ten native species large shrubs (of a size of at least 5 gallons) shall be</u> planted for each 50 linear feet of landscape buffer. Three small shrubs (of a size of at least one-gallon) may be planted for up to two required large shrubs.
1024 1025	c. Existing preserved trees and shrubs located within the greenbelt may be credited toward these requirements.
1026 1027	d. <u>All plantings shall be supported by irrigation necessary to sustain growth and good</u> <u>health of the trees and shrubs.</u>
1028 1029 1030	e. All required landscape screening shall be, or shall achieve, at least six feet (6') in height and at least ninety percent (90%) opacity within two (2) years of initial installation.
1031 1032 1033 1034	(3) No fences or landscaping required under this section shall be constructed installed without prior approval of the landscaping construction plans by the city council and the installation construction shall be in compliance comply with such approval and with all other applicable requirements of the city.

- (4) No building shall be constructed with windows, porches or other features which provide
   a view from the building into a dwelling located on an abutting lot.
- 1037 (5) Any lighting to illuminate parking lots, buildings or other structures shall not exceed the height of such buildings or structures, and shall be installed in a manner <u>consistent with</u>
   1039 <u>the lighting standards of this Division and</u> which directs or shields the light <u>downward</u>
   1040 and away from nearby dwellings.
- 1041

### 1042 Sec. 107-110. Parking spaces.

- (a) Except as otherwise provided in section 107-317 this chapter, off-street parking shall be provided in the following ratios: of not less than one parking space:
- 1045 (1) When the front face of the building is separated from the front lot line by a drive isle or
   1046 parking lot, one parking space for each 250 square feet of gross floor area in the
   1047 particular building shall be provided.
- 1048(2) When the front face of the building is located on the front lot line or separated by only1049a sidewalk and or landscaped area from the front lot line, one parking space for each1050500 square feet of gross floor area in the particular building shall be provided.
- 1051 (1) For each 250 square feet of gross floor area in the particular building in a C-1 district;
   1052 and
- 1053 (2) For each 200 square feet of gross floor area in the particular building in a C-2 district.
- (b) Where possible, shared parking is encouraged. Parking areas which are adjacent to a residential district or a required greenbelt buffer shall be limited to a maximum of one drive isle with one row of parking on each side.
- 1057 (c) Parking requirement reduction. The building official may reduce the amount of required
   1058 parking by a maximum of 40 percent upon a written request from the property owner
   1059 demonstrating that if the reduction is granted:
- 1060 (1) The reduced parking is sufficient for the proposed use;
- (2) The granting of the reduction will not result in increased on-street parking in adjoining
   neighborhoods;
- 1063 (2) There will not be a detrimental impact to adjacent properties; and
- 1064(3) The reduction in available parking will not create traffic congestion or public safety1065hazards.
- 1066 (4) Trail Incentives for property on the north side of Bee Cave Road abutting Eanes Creek.
- 1067 Property located north of Bee Cave Road adjacent to Eanes Creek where land or a
- 1068 trail/pedestrian easement has been dedicated to and accepted by the City for the Eanes
- 1069 Creek trail may claim a 10% reduction in minimum parking requirements.

(d)(b) Required parking spaces shall be located on the same lot as the building for which the parking spaces are required or within 300 feet of such building. Where required parking spaces are located at a place other than the lot on which the building to which the space pertains is located, there must be a valid, binding written commitment that such property

- shall be used to fulfill the parking requirement in a form acceptable to the city council. Suchcommitment shall be made enforceable by the city council.
- 1076 Sec. 107-111. Signs.
- 1077 Except as otherwise provided under this article, signs shall be governed by the regulations 1078 of the city sign ordinance.

#### 1079 Sec. 107-112. Other requirements.

- 1080 Each permitted use shall:
- (1) Be conducted wholly within an enclosed building appropriate to such use (except in the case of a personal wireless telephone service facility for which a special use permit is issued); and
- 1084 (2) Where a special use permit is granted for cafes, cafeterias, or restaurants, such permit
   1085 may also authorize outdoor dining.
- 1086 (2) Provide for the temporary storage of solid waste in an unobtrusive manner approved by
   1087 the building official.
- 1088 Sec. 107-113. <u>Reserved.</u> Prohibitions.
- 1089 The following are specifically prohibited:
- 1090 (1) Accessory or temporary buildings;
- 1091 (2) The manufacture of any product for sale;
- 1092 (3) Activities involving the conduct of major automobile repairs, body repair or painting,
   1093 welding, storage of dismantled or nonoperational vehicles, sale of used automobile
   1094 parts, or the sale of new or used motor vehicles;
- 1095 (4) The use of parking lots or front yards for the display, sale or storage of merchandise,
   1096 motor vehicles, equipment, containers or waste material;
- 1097 (5) The wholesale processing of food;
- 1098 (6) Activities which create odors, excessive light, electronic interference, smoke, dust, dirt,
   1099 noise, fumes, glare, vibration, the presence of vermin or rodents, or other undesirable
   1100 or hazardous conditions; or
- (7) The provision of personal services, or the display, sale or advertisement of any product
   that adversely affects the health, safety, or general welfare of the city; or
- 1103 (8) Retail establishments, other than restaurants, may not be open to the public between
   1104 the hours of 10:00 p.m. and 7:00 a.m. the following day. These restrictions do not
   1105 apply to automated retail services, including, but not limited to, automated teller
   1106 machines and gasoline pumps. Restaurants will be subject to hours of operation as set
   1107 forth in the special use permit.

### 1108 Sec. 107-114. <u>Reserved. Use and buildings.</u>

1109 Notwithstanding any provision in this division, any use that would be permitted in a

1110 residential district, but which is conducted in a commercial district, shall comply only with the

- 1111 regulations that would be applicable to the use if it were conducted in the residential district, to
- 1112 the extent applicable.
- 1113 Sec. 107-115. Impervious cover.
- (a) Impervious cover shall not exceed 50 percent of the total area of any lot in <u>the Commercial</u>
   <u>District (C) a commercial district except as provided in subsection (b).</u>
- 1116 (b) Exceptions:
- (1) <u>A total of 55% of the total area of any lot in the C district may be impervious cover if the increase in impervious cover does not create any increase in stormwater runoff (either volume or rate of flow of runoff).</u>
- (2) A total of 60% of the total area of any lot in a commercial district may be impervious 1120 cover upon the following conditions: (i) if the site plan includes permanent low impact 1121 development (LID) stormwater practices (such as rainwater harvesting, green roofs, bio-1122 retention, rain gardens, infiltration/filter strips, and conservation landscaping using native 1123 plants and trees that promote the area's natural habitat, and natural area preservation) 1124 above and beyond any required preservation of natural areas that reduce stormwater 1125 discharge such that the increase in impervious cover does not create any increase in 1126 stormwater runoff either volume or rate of flow of runoff; (ii) the site plan meets all 1127 TCEO best management practices for water quality, and (iii) the site plan meets the 1128 design criteria specified in Sections 107-39, 107-109, 107-116. 1129
- (c) <u>An application under subsection (b) shall include a drainage plan certified by a registered</u>
   professional engineer as consistent with city requirements and all permanent low impact
   <u>development (LID) stormwater practices required under subsection (b)(1) or (2), as</u>
   <u>applicable, along with a proposed plan describing the manner in which the LID practices and</u>
   facilities and design criteria specified in Sections 107-39, 107-109, 107-116 will be
- implemented and maintained for throughout the useful life of the project.
- (d) Prior to the issuance of a Certificate of Occupancy in connection with such a permit, the
   applicant shall submit a letter of certification from a registered professional engineer stating
   that the site's stormwater management and drainage facilities as built meet all impervious
   cover, city and LID stormwater management and water quality requirements, and were
   constructed in accordance with the approved permit.
- (bc) Grass-crete set in sand shall be deemed to be 50 percent impervious cover; paving stones,
  ungrouted, set in sand, are deemed to be 75 percent impervious cover. Revisions to these
  materials and other materials and applications may be reviewed by the city council and their
  appropriate impervious cover assigned by the council. City Council may establish a list of
  materials and corresponding impervious cover values. This list may be reviewed and revised
  by City Council from time to time. An approved and current list of such revisions shall be on
- file with the city.

1148 1149	(f) <u>No variance may be granted to exceed the maximum impervious cover limitations of this</u> <u>section</u>
1150	
1151	Sec. 107-116. Compatibility standards.
1152 1153 1154 1155 1156 1157	<ul> <li>(a) <u>Screening of storage and mechanical equipment</u>. All storage areas and mechanical equipment must be screened from view from any adjacent residential district lot and any public street. Ground level facilities and equipment may be screened with wood fencing (with a smooth side of the fencing facing the residential district lot or public right-of-way), or brick, limestone, or other native stone walls. All mechanical equipment (including AC units, vents, and wireless facilities) must be located in the following manner:</li> </ul>
1158	(1) <u>Under the roof;</u>
1159	(2) <u>Contained within the building:</u>
1160 1161 1162 1163	(3) On the ground and screened from view from any adjacent residential district lot and any public street by wood fencing (with a smooth side of the fencing facing the residential district or public right-of-way), or materials compatible with the exterior of the building as may be approved by the building official; or
1164 1165	(4) On the roof and shielded from view from any adjacent property and any public street with an enclosure constructed of the same exterior materials as the building.
1166 1167	(5) <u>The permit application shall include an exhibit demonstrating compliance with these</u> screening requirements and adjacent sightlines.
1168 1169 1170 1171 1172 1173 1174 1175 1176 1177 1178 1179	<ul> <li>(b) <i>Roof design.</i> Except for buildings with a ground floor area of 8,000 square feet or more, all roofs of buildings must be of pitched-type construction (hip or gable-type roofs with a minimum pitch of 3:12). For buildings with a ground floor area of 8,000 square feet or more, all roofs of buildings must be of pitched-type construction (hip or gable-type roofs with a minimum pitch of 3:12) or have architectural elements that give the appearance of pitched-roof construction. Roofs generally must be a combination of pitched, gabled, or sloped elements. Pitched and "flat" roof areas must be designed and arranged to provide maximum aesthetic appeal and provide screening of equipment, AC units, vents, wireless facilities, and accessories from any view from a lot in a residential district of the city and any view from Bee Cave Road. Roof mounted solar panels shall be designed so as to be consistent in pitch or slope with the roof or masked in such a manner as to be unobtrusive when viewed from any adjacent lot.</li> </ul>
1180 1181 1182 1183 1184 1185	<ul> <li>(c) <u>Screening of trash receptacles</u>. All trash receptacles shall be screened from public view and neighboring property view with wood fencing (with the smooth side of the fencing facing the residential district or public right-of-way), or brick, limestone, or other native stone walls. The enclosure shall be a minimum of eight feet (8') in height with gates. Gates shall be of a solid sight obscuring material and shall be closed at all times except when loading or unloading.</li> </ul>
1186	(d) Landscaping buffers. The following landscaping and buffers are required:
1187 1188	(1) <u>Along public rights-of-way. A landscaping buffer is required along any public right-of-</u> way. The landscape buffer along public rights-of-way shall be located between the lot

1189 1190 1191 1192 1193 1194 1195 1196 1197	<ul> <li>line adjacent to the right-of-way and any impervious cover on the lot, including parking, and along any rear lot pedestrian paths or trail along Eanes Creek. The landscaping buffer shall consist of trees with a mature height of at least six feet planted at a ratio of 1 tree per 25 feet of linear frontage along the public right-of-way to shade adjacent sidewalks and any pedestrian path and may include shrubs with a mature height of at least three feet. The grouping or clustering of trees as necessary to accommodate driveway spacing, utilities, drainage facilities, or similar site features is permitted.</li> <li>(2) Parking area landscaping. Parking areas shall be screened from any adjacent public right-of-way with a ten-foot deep landscaping buffer.</li> </ul>
1198 1199 1200 1201	<ul> <li>a. <u>The landscaping buffer shall be planted with trees planted at a ratio of 1 tree per 25</u> feet of linear frontage along the right of way, and with shrubs and other landscaping with a mature height of at least three (3) feet, planted at sufficient density to disrupt sightline into the parking area and screen vehicular headlights.</li> </ul>
1202 1203 1204 1205	<ul> <li>b. One tree is required for every six parking spaces and may be located in landscaped islands, peninsulas, or medians. Tree preservation is encouraged, thus preservation of an existing protected tree shall be provided credit in accordance with Section 107-121(c)(3).</li> </ul>
1206 1207 1208 1209	<ul> <li>c. No parking space shall be located further than 50 feet from a tree.</li> <li>d. Impervious paving over the critical root zone of any existing tree is prohibited, and any approved paving shall be porous pavement to allow water and air exchange, or other acceptable means to preserve the health of the tree.</li> </ul>
1210 1211 1212 1213 1214 1215	e. <u>All required tree plantings shall be installed prior to the occupancy or use of property.</u> <u>Where compliance is not practicable due to the season of the year, the building</u> <u>official or his/her designee may grant a temporary certificate of occupancy. Any</u> <u>temporary certificate of occupancy may be revoked, after 30 days' written notice to</u> <u>the occupant and the owner of the affected property, if tree plantings are not</u> <u>undertaken as required under this article.</u>
1216 1217 1218 1219 1220 1221 1222 1223 1224 1225 1226 1227 1228 1229	<ul> <li>(3) Each required tree shall be at least 12 feet high when planted and shall be maintained in a healthy condition. Said trees shall not be pruned except either to remove dead wood, or to prevent growth or to remove existing growth lower than 15 feet above the ground. Existing trees having a height of at least 11 feet may be counted as required trees, provided that the ground beneath the canopy remains unimproved. Any species of tree which does not normally grow to a height of 15 feet in the city, as determined by the city arborist or other competent person designated by the city administrator, shall not qualify as a required tree under this section. Any required buffer areas or trees required to be planted by this chapter shall be counted toward satisfying this requirement. All landscaping and buffering required by this section must be maintained by the property owner. If at any time after the issuance of a Certificate of Occupancy, the approved landscaping is found to be in nonconformance with standards and criteria of this section, notice by the City may be issued to the owner, citing the violation and imposing a fine pending compliance with this section.</li> </ul>
1230 1231	(4) An exception to the requirements of this subsection (d) may be approved by the building official for the location of a driveway in required landscaped areas.

1232 1233 1234	(e) <u>Removal of vegetation from the city right-of-way</u> . Any excavation, grading, or site clearance of a lot that involves the removal of vegetation from the city's right-of-way is prohibited without prior approval of the city building official.
1235 1236 1237 1238 1239 1240	(a) <u>Trash disposal, storage and mechanical equipment. All trash disposal areas, storage areas and mechanical equipment must be screened from view from any residential district and any public street by wood fencing (with a smooth side of the fencing facing the residential district or public right-of-way), or brick, limestone, or other native stone walls for ground-level facilities, and an enclosure constructed of the same exterior materials as the building for any mechanical equipment located on the roof.</u>
1241 1242 1243 1244 1245 1246 1247 1248 1249 1250 1251 1252 1253 1254 1255 1256	(b) Roof design. Except for buildings with a ground floor area of 8,000 square feet or more, all roofs of buildings must be of pitched type construction (hip or gable-type roofs with a minimum pitch of 3:12). For buildings with a ground floor area of 8,000 square feet or more, all roofs of buildings must be of pitched-type construction (hip or gable-type roofs with a minimum pitch of 3:12) or have architectural elements that give the appearance of pitched-roof construction. Roofs generally must be a combination of pitched, gabled or sloped elements, and the materials used must be compatible and complementary to the masonry. These pitched areas may be metal with nonreflective finishes or nonmetallie clay or concrete tile. Except for buildings less than 8,000 square feet of floor space, composition or wood shakes and shingles may not be utilized. Exposed metal roof decks that reflect light in a glaring manner, such as galvanized steel sheets, are specifically prohibited. Pitched and "flat" roof areas must be designed and arranged to provide maximum aesthetic appeal and provide sereening of undesirable roof surfaces, equipment and accessories from any view from a lot in a residential district of the city and any view from Bee Cave Road. All mechanical equipment must be located in the following manner: under the roof; contained within the building; on the ground; or shielded from view as approved by the city council.
1257 1258 1259 1260 1261 1262 1263 1264 1265 1266 1267 1268 1269	<ul> <li>(c) Lighting. Lighting fixtures installed to illuminate parking lots, buildings or other structures may not exceed the height of the buildings or structures, if attached thereto, or, if pole-mounted, a height of 24 feet. All exterior lighting must be shielded and down-turned to direct light away from nearby dwellings and to concentrate the light within the lot. Exterior lightbulbs may not exceed 400 watts.</li> <li>(d) Landscaping buffers. A ten-foot landscaping buffer is required between buildings on separate lots in a professional and business office district (C-1) or the business district (C-2) with a minimum of five feet of such buffer located on each such lot, as well as between all parking lots in a commercial district and any public right of way. The landscaping buffer must consist of shrubs or trees with a mature height of at least six feet planted at sufficient density to visually disrupt the outlines of buildings, pavement, and other structures; provided, however, that plant material located at the front of a site or between buildings (as determined by the building official) may consist of shrubs or trees with a mature height of a site or between buildings (as determined by the building official) may consist of shrubs or trees with a mature height of a site or between buildings (as determined by the building official) may consist of shrubs or trees with a mature height of a site or between buildings (as determined by the building official) may consist of shrubs or trees with a mature height of a site or between buildings (as determined by the building official) may consist of shrubs or trees with a mature height of a site or between buildings (as determined by the building official) may consist of shrubs or trees with a mature height of at least three</li> </ul>
1270 1271	<u>feet.</u>

#### Sec. 107-117. Permitted uses. 1272

(a) No area, building, or structure within the land may be used, constructed, or altered, except as 1273

1275 1276	(1) Uses permitted in the residential district, excluding dwelling uses or subdivision sales offices;
1277 1278 1279 1280 1281 1282	(2) Administrative, professional, and business offices and services, including account, architecture, attorney, computer services (including research and design) engineer, physician, veterinary services, broker, consultant, insurance agent, property management, investment, personnel, travel, secretarial, telephone answering, photocopy and reproduction, real estate agent, or similar administrative, professional, and business offices.
1283 1284	(3) Accessory structures, other than buildings, and uses customarily incidental to these administrative, professional, or business offices.
1285	(4) Retail bakeries;
1286	(5) Barbershops or beauty shops:
1287	(6) Craft or hobby shops;
1288	(7) Department, sporting goods, novelty, variety, or toy stores;
1289	(8) Drugstores;
1290	(9) Laundry pickup and dry cleaning pickup stations;
1291	(10) Florist shops;
1292	(11) Antique stores;
1293	(12) Household or office furniture, furnishings, or appliance stores;
1294	(13) Jewelry or optical goods stores;
1295	(14) Shoe repair shops;
1296	(15) Variety stores;
1297	(16) Wearing apparel shops;
1298	(17) Retail uses which supply the everyday shopping needs of residents of the city.
1299	
1300	Sec. 107-118. Special uses.
1301 1302	(a) Subject to approval by the city council, the following special uses may be permitted in the C district:
1303	(1) Facilities for assembling of and testing electronics components;
1304	(2) Child day care facilities, provided this is the only use on the particular lot;
1305	(3) Banks or savings and loan associations, including automated teller machines (ATMs);
1306 1307	(4) Parking garages, provided that the garage is an accessory to the primary use on the same lot or an adjacent commercial lot;
1308 1309	(5) For lots with frontage on Bee Caves Road, a personal wireless telephone service facility:

1310	(6) Research laboratories;
1311	(7) Cafes, cafeterias, or restaurants without outdoor dining;
1312	(8) Cafes, cafeterias, or restaurants with outdoor dining;
1313	(9) Convenience stores;
1314	(10) Grocery or food specialty stores;
1315	(11) Package liquor stores;
1316	(12) Automotive service stations;
1317 1318	(13) Parking garages, provided that the garage is an accessory to the primary use on the same lot or an adjacent commercial lot;
1319	(14) Camera or photography supply stores;
1320	(15) Clinics without overnight facilities;
1321	(16) Hardware stores;
1322	(17) Art and photography studios; and
1323	(18) Facilities for assembling computer software products.
1324	
1325	Sec. 107-119. Prohibited uses.
1326 1327	(a) All uses not specifically permitted under section 107-117 and section 107-118 are prohibited, including, but not limited to, the following:
1328	(1) Accessory and Temporary buildings;
1329	(2) The manufacture of any product for sale;
1330 1331 1332	(3) Activities involving the conduct of major automobile repairs, body repair or painting, welding, storage of dismantled or nonoperational vehicles, sale of used automobile parts, or the sale or rental of new or used motor vehicles;
1333 1334	(4) The use of parking lots or front yards for the display, sale, or storage of merchandise, motor vehicles, equipment, containers, or waste material;
1335	(5) The wholesale processing of food;
1336 1337 1338	(6) Activities which create odors, excessive light, electronic interference, smoke, dust, dirt, noise, fumes, glare, vibration, the presence of vermin or rodents, or other undesirable or hazardous conditions;
1339	(7) Veterinarian services and kennel services;
1340 1341	(8) The repair, sale, resale, manufacture, refurbishment, or storage of boats, trailers, mobile homes, or recreational or sport vehicles;
1342	(9) Laundries or dry cleaning plants;
1343	(10) Music studios;
1344	(11) Monument sales or funeral homes and related services;

1345	(12) Warehouses or the rental of storage space for personal or commercial property;
1346	(13) Junkyards;
1347	(14) Painting sales or service, except to the extent incidental to an otherwise permissible
1348	use;
1349	(15) Assisted living, retirement, nursing home, or convalescent services or facilities;
1350	(16) Tire retread facilities;
1351 1352	(17) Sexually oriented businesses, including, but not limited to, modeling studios and dating or escort services businesses;
1353	(18) Hotel and motel; and
1354	(19) Dwelling uses or subdivision sales offices.
1355 1356 1357 1358 1359	(b) Retail establishments, other than restaurants, may not be open to the public between the hours of 10:00 p.m. and 7:00 a.m. the following day. These restrictions do not apply to automated retail services, including, but not limited to, automated teller machines and gasoline pumps. Restaurants will be subject to hours of operation as set forth in the special use permit.
1360	Sec. 107-120 Tree Canopy Management within the Commercial District (C).
1361	(a) <u>Definitions. For purposes of this section</u> ,
1362 1363 1364 1365	(1) <u>A "protected tree" shall be a tree of a "protected species" tree as defined in Part II, Land Development Code, Chapter 107, Division 10, Subdivision 2 (Sections 107-369 through 107-396) having a trunk with a diameter not less than 12 inches nor more than 24 inches, measured 4 1/2 feet above natural grade, as measured by an arborist.</u>
1366 1367 1368 1369	<ul> <li>(2) <u>"Heritage tree" means a tree of a "protected species" as defined in Part II, Land</u> <u>Development Code, Chapter 107, Division 10, Subdivision 2 (Sections 107-369 through</u> <u>107-396) having a diameter of 24 inches or more, measured 4½ feet above natural grade,</u> <u>or a tree cluster, as measured by an arborist.</u></li> </ul>
1370 1371	(3) <u>"Diameter at breast height" or (DBH) means the diameter of a tree at a height of 4 1/2</u> feet above natural grade.
1372 1373 1374 1375	(4) "Critical root zone" means "the area around and under a tree having a radius of one foot per inch of DBH from the trunk of the tree outwards and twenty-four inches inn depth. For example, for a tree having a 10-inch DBH, the critical root zone is 10 feet out from the trunk and twenty-four inches deep.
1376 1377	(5) <u>"Tree Cluster" means a cluster of three or more trees of a "protected species" located less</u> than ten feet apart having a combined total diameter of 24 inches or more.
1378 1379 1380 1381 1382	(b) Part II, Land Development Code, Chapter 107, Division 10, Subdivision 2 (Sections 107-369 through 107-396) addressing protection of protected trees, shall apply to any property within any zoning district other than the residential zoning district. To the extent of any conflict between Part II, Land Development Code, Chapter 107, Division 10, Subdivision 2 (Sections 107-369 through 107-396) and this Section, this Section shall control.

1383	(c) In addition to the requirements of subsection (b), the following requirements for the
1384	preservation and protection of protected and heritage trees shall apply to any property,
1385	including any property within the city's rights-of-way, within any zoning district other than
1386	the residential zoning district.
1387	(1) Permit required. A grading plan, tree survey, and tree protection plan shall be submitted
1388	prior to any tree removal, clearing or grading, filling, or other form of site development.
1389	No tree may be removed, nor shall any clearing or grading permit, site development plan,
1390	building permit, or tree removal permit be issued until a tree survey is submitted and tree
1391	protection plan is submitted and approved.
1392	(2) Tree survey requirements. The tree survey shall address all requirements specified in
1393	Section 107-376, Development Application Requirements, indicate all existing, live,
1394	healthy trees with an eight-inch or larger diameter and all protected and heritage trees,
1395	and shall indicate the diameter, location, and species of each tree. Trees observed to be
1396	distressed will be indicated with an asterisk on the tree list. Trees shall be represented by
1397	circles indicating the diameter of the tree. Unbroken circles indicate trees that are to
1398	remain. Dashed circles indicate trees that are to be removed, including trees identified to
1399	be distressed. Protected trees proposed to be removed to accommodate the development
1400	shall be indicated, along with the proposed replacement trees.
1401	(3) Credit for preservation of existing trees. Preservation of existing protected species trees
1402	and heritage trees that are located outside the required 75-foot greenbelt may be credited
1403	toward required plantings (for example, landscape requirements, street trees, trees in
1404	parking areas) but not for required mitigation according to the following table:

1405

Type of tree	DBH	Credit factor *
Protected species	<u>4-7.9 inches</u>	<u>1.15:1</u>
Protected species	<u>8-12 inches</u>	<u>1.5:1</u>
Protected species	greater than 12 inches	<u>2.0:1</u>
Tree cluster		1.5:1 for each inch within the cluster

- Where the application of a credit factor produces a fractional number, rounding up to the next whole number of "credited" trees is permitted.
- 1409Example: Preservation of one 10-inch diameter protected species tree produces a credit1410equal to 1.5 trees of required planting.
- 1411 (4) <u>Mitigation. Any protected or heritage trees that are removed as a result of approval of a</u>
   1412 <u>Tree Removal Permit must be mitigated by planting of a tree of the same species on the</u>
   1413 <u>same property in the following ratios:</u>
- 1414a.for each protected tree removed, one new tree of a protected species having a similar1415mature canopy spread as the removed tree, with a DBH of at least four inches and1416fourteen feet in height,

1417 1418 1419		b. for each heritage tree removed, three new trees of a protected species having a similar mature canopy spread as the removed tree, with a DBH of at least four inches and fourteen feet in height.
1420 1421 1422 1423 1424		An exception to the mitigation requirements may be granted by the Building Official, with the approval of the City Arborist, if the applicant demonstrates: (1) the existing tree canopy would prohibit the growth of the replacement tree(s); or (2) the required replacement trees to be installed would be planted under the canopy of an existing tree. A permit authorizing the removal of a protected or heritage tree shall require mitigation
1425 1426 1427 1428 1429 1430 1431	(5)	as specified above. Prohibition on removal of heritage trees. Removal of a heritage tree is prohibited unless a Heritage Tree Removal Special Exception is granted under Subsection (6) or a certified arborist confirms that the heritage tree is either: (i) dead; (ii) is an imminent hazard to life or property, and the hazard cannot reasonably be mitigated without removing the tree, in whole or in part; or (iii) is diseased and restoration to sound condition is not practicable or the disease may be transmitted to other trees and endanger their health. The city administrator shall have the authority to determine whether such desumentation is in
1432 1433 1434 1435 1436	(6)	administrator shall have the authority to determine whether such documentation is in order and may consider specific safety situations in light of potential hazards to life or property. In the case of an imminent hazard to life or property under subsection (ii), documentation may be submitted within 72 hours after the action is taken. Heritage Tree Removal Special Exception. Except as provided in subsection (5), removal
1436 1437 1438 1439 1440 1441 1442	(0)	of a heritage tree is prohibited unless a Heritage Tree Removal Special Exception is granted by the Board of Adjustment upon a finding that: (i) all reasonable efforts have been made to avoid removing the tree, (ii) the location of the tree precludes all reasonable access to the property or all reasonable use of the property, and (iii) removal of the tree is not based on a condition caused by the method or design chosen by the applicant to develop the property.
1443 1444 1445 1446 1447 1448 1449 1450 1451 1452 1453	(7)	Limitation on removal of a protected tree. A protected tree may be removed upon the determination of the City Arborist and approval of the Building Official if: (i) the tree is damaged by natural causes or is diseased beyond the point of recovery, (ii) the tree is in danger of falling, or (iii) the tree is dead. Any application to remove a protected tree shall be supported by certification by a certified arborist that one or more of these conditions exists and such conditions shall be reviewed by the City Arborist. In addition, removal may be approved upon the grant of a special exception by the Board of Adjustment upon a finding that (i) all reasonable efforts have been made to avoid removing the tree, (ii) the location of the tree precludes all reasonable access to the property or all reasonable use of the property, and (iii) removal of the tree is not based on a condition caused by the method or design chosen by the applicant to develop the property.
1454 1455		e- and post-construction tree protection plan. A pre- and post-construction tree protection n shall be submitted with the tree permit and shall include the following:
1456 1457 1458 1459 1460	(1)	Irrigation and fertilization are required for any protected or heritage tree that will be or have been disturbed by construction activities, including disturbance of the critical root zone. Fertilizers must be phosphate-free. The tree protection plan shall describe the plan for irrigation and fertilization during the construction period until final installation of all landscaping.

4464	(2) The two protection also shall describe all measures to be taken during construction to
1461 1462	(2) <u>The tree protection plan shall describe all measures to be taken during construction to</u> protect any protected and heritage trees from damage during construction, including rigid
1462	fencing, shielding, and signage, as necessary. Tree protection shall include rigid fencing
1465	placed with a radius of at least ten feet from the trunk or at the critical root zone,
1464	whichever is greater, unless property lines or other features prohibit a complete radius.
1466	Rigid fencing shall consist of chain link or wood fencing not less than four feet high at
1467	the drip line of the tree. Stakes shall be no more than six feet apart and at least 1 <sup>1</sup> / <sub>2</sub> deep
1468	into the ground. Rigid fencing shall be at least three feet in height. Tree protection shall
1469	remain in place until final landscaping installation is approved by the city administrator or designee.
1470	
1471	(3) Protection of critical root zone. Construction within or impervious paving over the
1472	critical root zone of any protected or heritage tree is prohibited. A minimum of 50% of
1473	the critical root zone of any protected tree or heritage tree must be preserved at natural
1474	grade and with natural ground cover. No cut or fill nor any deposit or stockpiling of
1475	earthen materials in their natural state greater than four inches will be located closer to
1476	the tree trunk than one-half the CRZ radial distance. No grade changes, excavation or
1477	trenching shall be permitted within the limits of the critical root zone unless adequate
1478	construction methods are approved by the city arborist.
1479	(4) Parking or storing of vehicles, equipment or materials allowed within the critical root
1480	zone or any protected or heritage tree is prohibited. The plan shall designate where all
1481	construction equipment and materials will be stored outside the critical root zone.
1482	(5) Activities requiring approval of the city arborist shall be identified in the tree protection
1483	plan and shall be submitted for review and comment to the city arborist, along with such
1484	fees as are required by the city to cover all costs of the review process.
1485	(e) <u>Violations/Penalties.</u>
1486	(1) It shall be an offense for a person:
1487	a. To fail to perform an act required by the provisions of this section;
1488	b. To fail to timely comply with any term of a permit issued pursuant to this section,
1489	including terms regarding the preservation of heritage trees and the planting and
1489	maintenance of required replacement trees;
1491	c. <u>To hire, engage, or permit any person engaged in the business of tree planting</u> ,
1492	maintenance, or removal to perform such services on property in the city without a
1493	permit issued by the city pursuant to this Code;
1494	d. Except as expressly allowed pursuant to this subdivision, to remove or to cause the
1495	removal of a heritage or protected tree without first obtaining a permit therefor;
1496	e. To transfer property subject to obligations arising from a permit issued pursuant to
1490	this section if all obligations with respect to such permit are not then fulfilled unless
1498	the transferee of the property agrees in writing submitted to the city secretary to
	assume such permit and all obligations with respect to the protection of heritage trees
1499	assume such permit and all obligations with respect to the protection of heritage trees and the planting and maintenance of required replacement trees; or
	<ul> <li>assume such permit and all obligations with respect to the protection of heritage trees and the planting and maintenance of required replacement trees; or</li> <li>f. To fail to submit an application for a permit as required by this section.</li> </ul>

1502	(2)	An offense shall constitute a Class C misdemeanor punishable by a fine not to exceed
1503		\$1,000.00. An offense committed intentionally, knowingly, recklessly, or with criminal
1504		negligence shall be punishable by a fine not to exceed \$2000.00 per offense. Each tree
1505		damaged or removed in violation of this division shall constitute a separate offense. A
1506		failure to plant and maintain a required replacement tree shall constitute a separate
1507		offense. Each day a violation continues shall constitute a separate offense. The owner or
1508		tenant of any building, structure, or premises and any designer, builder, contractor, agent
1509		or other person who knowingly commits, participates in, assists in or maintains such
1510		violation may each be found guilty of a separate offense and subject to the penalties as
1511		provided herein.
1512	(3)	The City Arborist, City Council, or other duly authorized city official may issue a stop
1513		work order in connection with site clearing, site preparation, any permitted development
1514		of the property from which a heritage tree is removed without authorization or upon the
1515		occurrence of any other violation of this subdivision or of any term of a permit issued
1516		pursuant to this subdivision. Any person, including a workman on the site, who fails to
1517		comply with a stop work order shall be guilty of a misdemeanor punishable as provided
1518		for in the penalty section hereof. It shall be unlawful for any person to do any work on
1519		the site covered by the stop work order unless and until a new permit, application, or site
1520		plan has been filed and processed in accordance with the provisions of this chapter and
1521		the City Council has granted approval to a new permit, application, or site plan which
1522		corrects the violations covered in the stop work order and all fees and fines have been
1523		<u>paid.</u>
1524	(4)	No certificate of occupancy shall be issued for a building or other structure that is not
1525		then in compliance with any permit issued pursuant to this subdivision. No certificate of
1526		occupancy shall be issued for a building or other structure that is not then in compliance
1527		with any permit issued pursuant to this subdivision for removal of a protected tree.
1528	(5)	Any temporary occupancy permit issued pending any completion of any required
1529		planting due to seasonal suitability of planting shall state the day by which planting shall
1530		be completed or an extension requested, and shall be revoked if the required planting is
1531		not completed or an extension granted by the stated date.
1532	(6)	Injunction and other remedies. Any tree removal or other work done contrary to any of
1533	(-)	the provisions of this Section or to any of the details contained in any final site plan
1534		approved by the City or to any of the conditions imposed in connection with the granting
1535		of any application required by this Section is hereby declared to be unlawful and shall
1536		constitute a violation of this Section. The City Council may direct the City Attorney to
1537		initiate injunction, mandamus, abatement, or any other action available in law or equity to
1538		prevent, enjoin, abate, or correct unlawful tree removal or other work.
1539	(f) <u>To</u>	the extent of conflict with another section of the Code, this section controls.
	0	
1540	Secs. I	07- <u>121</u> <del>117</del> —107-145. Reserved.
1541		
1542	{Amen	dments to Chapter 107 Zoning, Article II. District Regulations, Division 4. RESERVED}

1544	DIVISION 4. <u>RESERVED.</u> -PROFESSIONAL AND BUSINESS OFFICE ZONING DISTRICT (C-
1545	<del>1)</del>
1546	Sec. 107-146. Applicability.
1547 1548	The regulations set forth in this division shall apply to all land, buildings and structures in a professional and business office district (C-1).
1549	Sec. 107-147. Purpose.
1550	This district is intended to provide sites for quiet, low-density commercial office uses.
1551	Sec. 107-148. Permitted uses.
1552 1553	No area, building or structure within the land may be used, constructed or altered, except as follows:
1554 1555	<ul> <li>Uses permitted in a residential district, excluding dwelling uses or subdivision sales offices;</li> </ul>
1556 1557 1558 1559 1560 1561	(2) Administrative, professional and business offices and services, including account, architecture, attorney, computer services (including research and design) engineer, physician, veterinary services, broker, consultant, insurance agent, property management, investment, personnel, travel, secretarial, telephone answering, photocopy and reproduction, real estate agent, or similar administrative, professional business offices.
1562 1563	(3) Accessory structures, other than buildings, and uses customarily incidental to these administrative, professional or business offices.
1564	Sec. 107-149. Special uses.
1565 1566	Subject to approval by the city council, the following special uses may be permitted in a C-1 district:
1567	(1) Facilities for assembling of and testing electronics components;
1568	(2) Child day care facilities, provided this is the only use on the particular lot;
1569	(3) Banks or savings and loan associations;
1570 1571	(4) Parking garages, provided that the garage is an accessory to the primary use on the same lot or an adjacent commercial lot; and
1572 1573	(5) For lots with frontage on Bee Caves Road, a personal wireless telephone service facility.
1574	Secs. 107-1 <mark>50<u>46</u>—107-166. Reserved.</mark>
1575 1576 1577	<i>{Amendments to Chapter 107 Zoning, Article II. District Regulations, Division 5. Reserved}</i>

1578	DIVISION 5. <u>RESERVED. <del>BUSINESS ZONING DISTRICT (C-2)</del></u>
1579	Sec. 107-167. Applicability.
1580 1581	The regulations set forth in this division shall apply to all land, buildings and structures in a business district (C-2).
1582	Sec. 107-168. Permitted uses.
1583	No area, building or structure may be used, constructed or altered, except as follows:
1584	(1) Uses permitted in a C-1 zoning district;
1585	(2) Retail bakeries;
1586	(3) Barbershops or beauty shops;
1587	(4) Craft or hobby shops;
1588	(5) Department, sporting goods, novelty, variety or toy stores;
1589	(6) Drugstores;
1590	(7) Laundry pickup and dry cleaning pickup stations;
1591	(8) Florist shops;
1592	(9) Antique stores;
1593	(10) Household or office furniture, furnishings, or appliance stores;
1594	(11) Jewelry or optical goods stores;
1595	(12) Shoe repair shops;
1596	(13) Variety stores;
1597	(14) Wearing apparel shops; and
1598	(15) Retail uses which supply the everyday shopping needs of residents of the city.
1599	Sec. 107-169. Special uses.
1600 1601	Subject to approval by the city council, the following special uses may be permitted in a C-2 district:
1602	(1) Research laboratories;
1603	(2) Other special uses that meet the criteria set forth in this article;
1604	(3) Cafes, cafeterias or restaurants;
1605	(4) Convenience stores;
1606	(5) Grocery or food specialty stores;
1607	(6) Package liquor stores;
1608	(7) Automotive service stations;

1609 1610	(8) Parking garages, provided that the garage is an accessory to the primary use on the same lot or an adjacent commercial lot;
1611	(9) Camera or photography supply stores;
1612	(10) Clinics without overnight facilities;
1613	(11) Hardware stores;
1614	(12) Art and photography studios;
1615	(13) Facilities for assembling computer software products; and
1616 1617	(14) For lots with frontage on Bee Caves Road, a personal wireless telephone service facility.
1618	Sec. 107–170. Prohibited uses.
1619 1620	All uses not specifically permitted under section 107-168 or 107-169 are prohibited, including, but not limited to, the following:
1621	(1) Temporary buildings;
1622	(2) The manufacture of any product for sale;
1623 1624 1625	(3) Activities involving the conduct of major automobile repairs, body repair or painting, welding, storage of dismantled or nonoperational vehicles, sale of used automobile parts, or the sale of new or used motor vehicles;
1626 1627	(4) The use of parking lots or other outdoor areas for the display, sale or storage of merchandise, motor vehicles, equipment, containers or waste material;
1628	(5) The wholesale processing of food;
1629	(6) Activities which create a nuisance;
1630	(7) Veterinarian services and kennel services;
1631 1632	(8) The repair, sale, resale, manufacture, refurbishment or storage of boats, trailers, mobile homes or recreational or sport vehicles;
1633	(9) Laundries or dry cleaning plants;
1634	(10) Music studios;
1635	(11) Monument sales or funeral homes and related services;
1636	(12) Warehouses or the rental of storage space for personal or commercial property;
1637	(13) Pawnshops;
1638	<del>(14) Junkyards;</del>
1639 1640	(15) Painting sales or service, except to the extent incidental to an otherwise permissible use;
1641	(16) Assisted living, retirement, nursing home or convalescent services or facilities;
1642	(17) Tire retread facilities;

- (18) Sexually oriented businesses, including, but not limited to, modeling studios and dating 1643 or escort services businesses; 1644 (19) The display, sale or advertisement of any product that adversely affects the health, 1645 safety, or general welfare of the residents of the city; 1646 (20) Hotel and motel; and 1647 (21) Dwelling uses or subdivision sales offices. 1648 Secs. 107-17167—107-193. Reserved. 1649 1650 Amendments to Chapter 107 Zoning, Article II. District Regulations, Division 9. Planned Unit 1651 Developments, Sections 107-313 & 107-314} 1652 **DIVISION 9. Planned Unit Developments** 1653 1654 Sec. 107-313. Purpose. A planned unit development (PUD) is a permitted use within the C-1 district or the C-2 1655 district, the purpose of which is to encourage planned developments as a means of creating a 1656 superior community environment through unified planning and building operations; to provide 1657 adequate community facilities well located with respect to needs; to protect the natural beauty of 1658 the landscape; to encourage the preservation and more efficient use of open space; and to offer 1659
- an opportunity for greater flexibility and, consequently, more creative and imaginative design for the development of the city than is generally possible under the zoning regulations established elsewhere in this article.
- 1663 Sec. 107-314. General regulations.
- 1664 Regulations that apply in a C-1 district or a C-2 district shall apply to planned unit 1665 developments except as otherwise provided in this division.
- 1666
- 1667 *{Amendments to Chapter 107 Zoning, Article II. District Regulations, Division 9. Planned Unit Developments, Sections 107-316 & 107-317}*
- 1669 Sec. 107-316. Permitted uses.
- Except for uses permitted in a residential district, all uses permitted in a C-1\_district or a C-2 district shall be permitted in a PUD, and all special uses permitted in a C-1 district or a C-2 district, subject to the procedures for application and approval, and any restrictions provided therefor, shall be permitted in a PUD.
- 1674 Sec. 107-317. Parking adjustment for storage and warehouse areas. Mixed use zoning.
- 1675 Limited C-2 zoning may be granted for specified areas within the buildings or structures
   1676 located in C-1 zoning. A property owner unable to comply with parking requirements may
   1677 designate one or more specific areas within the buildings or structures for storage or warehouse

purposes. Such areas <u>Areas within a building</u> designated as storage or warehouse areas shall have parking spaces allocated in a ratio of one parking space for each 1,000 feet of storage or warehouse area.
{Amendments to Chapter 107 Zoning, Article II. District Regulations, Division 10. Landscaping, Subdivision 1. Non-Residential Regulations}
DIVISION 10. LANDSCAPING
Subdivision 1. <u>Landscaping</u> <del>Non-Residential</del> Regulations <u>for zones other than Residential</u> <u>District (R) and Commercial District (C)</u>
Sec. 107-340. Removal of vegetation from right-of-way.
Any excavation, grading or site clearance of a lot zoned for commercial use, including planned unit development, which involves the removal of vegetation from the city's right-of-way is prohibited without prior written approval of the city building official. Damaged, destroyed or removed trees having a height of 11 feet or more shall be restored in accordance with the landscape provisions of section 107-341 of this division.
Sec. 107-34 <mark>0</mark> 1. Landscape requirements.
(a) This subdivision is applicable to every lot in the city zoned for a use other than Residential District (R) or Commercial District (C), including a Planned Unit Development, with respect to which a building permit for any new structure or enlargement of any existing structure is issued. The provisions of this section are applicable to every lot zoned for a use other than residential, with respect to which a building permit for any new structure or enlargement of any existing structure is issued.
(b) Any excavation, grading, or site clearance of a lot that involves the removal of vegetation from the city's right-of-way is prohibited without prior written approval of the city building official. Damaged, destroyed, or removed trees having a height of 11 feet or more shall be restored.
(cb) <u>Twenty (20)</u> percent of the total area of each lot shall be devoted to landscaped open space, with one tree being required for each 2,000 square feet of area, or fraction thereof, of each lot. Each required tree shall be at least 12 feet high when planted and shall be maintained in a healthy condition. Said trees shall not be pruned except either to remove dead wood, or to prevent growth or to remove existing growth lower than 15 feet above the ground. Existing trees having a height of at least 11 feet may be counted as required trees, provided that the ground beneath the canopy remains unimproved. Any species of tree which does not normally grow to a height of 15 feet in the city, as determined by the city arborist or other competent person designated by the city administrator, shall not qualify as a required tree under this section. Any required buffer areas or trees required to be planted by this chapter shall be counted toward satisfying this requirement.

- (de) When off-street parking for ten or more vehicles is provided, there shall be landscaped open space within the perimeter of the parking area or areas, in the minimum amount of 18 square feet for each parking space. Said landscaped open space need not be contiguous, but there shall be at least one tree in each separate area. Said trees shall be included in computing the number of trees required in subsection (b) of this section.
- (ed) All required tree plantings shall be installed prior to the occupancy or use of property.
  Where compliance is not practicable due to the season of the year, the building official may
  grant a temporary certificate of occupancy providing an appropriate delay period in the
  installation of the required plantings shall grant an appropriate delay. Any temporary
  certificate of occupancy may be revoked, after 30 days' written notice to the occupant and
  the owner of the affected property, if tree plantings are not undertaken or maintained as
  required under this article.
- (f) All landscaping and buffering required by this section must be maintained by the property
   owner. If at any time after the issuance of a Certificate of Occupancy, the approved
   landscaping is found to be in nonconformance with standards and criteria of this section,
   notice by the City may be issued to the owner, citing the violation and imposing a fine
   pending compliance with this section.
- (eg) A nonresidential lot to which this Section applies that is adjacent to a public street or right-1733 of-way or that is adjacent to a residential property line shall have a landscaped greenbelt at 1734 least 20 feet in width measured from the property line parallel with and adjacent to each 1735 such street, right-of-way or residential property line. An exception may be approved by the 1736 city council for the location of a driveway in such required landscaped greenbelt if the city 1737 council finds that special traffic conditions affect the property, and that the interest of safety 1738 of the driving public and pedestrians would better be protected by the location of a 1739 driveway. in the area of the required greenbelt. Such greenbelt shall contain a minimum of 1740 one tree, not less than 12 feet in height, for every 500 square feet of greenbelt. 1741
- 1742 Secs. 107-34<u>32</u> 107-3<u>5968</u>. Reserved.
- 1743

1744	Subdivision 2	FEMA	Floodplain	Management in	<b>Zones Othe</b>	r Than	Residential
<b>x</b> /			i looupium	management m	Lones othe	1 1 116611	itesidentiai

- 1745 <u>Sec. 107-360. Clearing of vegetation in a floodplain.</u>
- 1746 (a) <u>This section applies to all zoning districts other than Residential District (R).</u>
- (b) Within a floodplain or special flood hazard area as identified by the Federal Emergency
   Management Agency, the removal of native vegetation is prohibited.
- 1749 (c) <u>This section does not prohibit:</u>
- a. <u>trimming or other ordinary maintenance of vegetation</u>,
- b. <u>removing dangerous, diseased, damaged, dead, or dying vegetation, or</u>
- 1752c. removing, trimming, or maintaining vegetation as necessary to protect public1753health and safety.

1754 1755 1756 1757 1758	<ul> <li>(d) An offense shall constitute a Class C misdemeanor punishable by a fine not to exceed \$1,000.00. An offense committed intentionally, knowingly, recklessly, or with criminal negligence shall be punishable by a fine not to exceed \$2000.00 per offense. Each tree damaged or removed in violation of this division shall constitute a separate offense. Each day a violation continues shall constitute a separate offense.</li> </ul>
1759 1760 1761 1762 1763 1764 1765 1766	<ul> <li>(e) The City Arborist, City Council, or other duly authorized city official may issue a stop work order in connection with site clearing, site preparation, or any permitted development of the property upon the occurrence of any other violation of this subdivision. It shall be unlawful for any person to do any work on the site covered by the stop work order unless and until a new permit, application, or site plan has been filed and processed in accordance with the provisions of this chapter and the City Council has granted approval to a new permit, application, or site plan which corrects the violations covered in the stop work order.</li> </ul>
1767 1768 1769 1770 1771 1772	(f) Injunction and other remedies. Any vegetation removal or other work done contrary to any of the provisions of this Section is hereby declared to be unlawful and shall constitute a violation of this Section. The City Council may direct the City Attorney to initiate injunction, mandamus, abatement or any other action available in law or equity to prevent, enjoin, abate or correct unlawful tree removal or other work.
1773	<u>Secs. 107-361 - 107-368. Reserved.</u>
1774	
1775	Sec. 107-343. Variances.
1776 1777 1778 1779 1780 1781	The city council is authorized, upon written appeal of a property owner or developer subject to the requirements of this division, to grant a variance from the requirements of this division as will not be contrary to the public interest, where, due to special conditions, literal enforcement of the requirements of this division will result in unnecessary hardship, and so that the spirit of this division shall be observed and substantial justice done. In considering any proposed variance, the following rules shall be observed:
1782 1783	(1) The applicant for the variance must present to the city council a set of plans setting out the applicant's proposal and the nature of the proposed variance.
1784 1785	(2) The proposed variance may not substantially adversely affect any adjoining property or the general welfare of the community.
1786 1787 1788 1789	(3) The city council must find that the granting of the variance will not merely serve as a convenience to the applicant but will serve to alleviate some demonstrable and unusual hardship or difficulty based on the condition of the affected property or surrounding areas.
	urous.
1790	<del>Sees. 107-343 - 107-368. Reserved.</del>
1790 1791	

1793 Landscaping, Subdivision 2. Residential Tree Canopy Management}

1794			Subdivision 23. Residential Tree Canopy Management
1795 1796 1797	{Am	endn	nents to Chapter 107 Zoning, Article III. Special Uses, Section 107-397 Applicability}
1798			ARTICLE III. – SPECIAL USES
1799	Sec.	107-	<b>397.</b> Applicability.
1800 1801 1802 1803 1804	<del>2),</del> a	<mark>comi</mark> i gove	regulations set forth in this article shall apply to land, buildings and structures located <u>mercial district (C)</u> , professional and business office district (C-1), a business district (C-ernment <u>al</u> and institutional zoning district (GI), a park zoning district (P), a hospital istrict (H), and a PUD.
1805 1806			nents to Chapter 107 Zoning, Article III. Special Uses, Section 107-401 Criteria le to individual special uses}
1807	Sec.	107-	401. Criteria applicable to individual special uses.
1808 1809 1810 1811	(a)	alco follo	bholic beverages sold in a restaurant for on-premises consumption. A proposal to sell holic beverages in a restaurant for on-premises consumption must comply with the owing specific criteria and conditions, as well as the general criteria prescribed under ion 107-400:
1812 1813		(1)	The restaurant where alcoholic beverages are proposed to be sold is not located within 300 feet of a church or school;
1814 1815		(2)	The restaurant where alcoholic beverages are proposed to be sold is not located on property, two or more sides of which abut property in a residential district;
1816 1817		(3)	The gross receipts derived from the sale of alcoholic beverages shall not exceed the gross receipts derived from the sale of food; and
1818 1819		(4)	The permit shall be reviewed annually by the city secretary and if reissued, reissued at the end of the city's fiscal year.
1820	(b)	Alco	bholic beverages sold in grocery stores for off-premises consumption.
1821 1822		(1)	The grocery store where the alcoholic beverages are proposed to be sold is not located within 300 feet of a church or school;
1823 1824		(2)	The grocery store where the alcoholic beverages are proposed to be sold is not located on property, two or more sides of which abut property in a residential district;
1825 1826		(3)	The permit shall be reviewed annually by the city secretary and if reissued, reissued at the end of the city's fiscal year;
1827 1828		(4)	Additional fees are to be collected after three years' operation in accordance with alcoholic beverage commission permit rules; and
1829		(5)	A permit shall only be granted if:

1830 1831 1832		a. The applicant agrees that all litter associated with off-premises consumption of alcoholic beverages within 200 feet of the applicant's premises is presumed to be the applicant's; and
1833 1834		b. The applicant agrees to collect and dispose of all litter within 200 feet of the boundary line of the premises from which alcoholic beverages are sold.
1835 1836 1837	(c)	Banks/savings and loan associations in C-1 districts. A proposed bank or savings and loan association in a C-1 district must comply with the following specific criteria and conditions, as well as the general criteria prescribed under section 107-400:
1838		(1) The site plan must provide adequate stack space for motor vehicles;
1839 1840		(2) The site shall be designed and developed in a manner that will not impede the flow of traffic in the vicinity of the bank or savings and loan association;
1841 1842 1843		(3) The site plan shall provide for adequate landscaping and the maintenance of landscaped areas shall be governed by the provisions of restrictive covenants enforceable by the city; and
1844 1845		(4) There shall be no more than one curb cut for access to the office complex unless otherwise approved by the city council.
1846 1847 1848 1849 1850	(d)	Personal wireless telephone service facility in certain parts of a C-1, C-2, and H district, and a PUD. A proposed personal wireless telephone service facility on a lot with frontage on Bee Caves Road in a C-1, C-2 or H district or in a PUD must comply with the following specific criteria and conditions as well as the general criteria prescribed under section 107-400:
1851 1852 1853 1854		(1) The facility shall have a design and appearance that mimics other uses and ancillary structures in the vicinity, such as a flagpole, tree trunk or other object compatible with surrounding buildings and uses, or, in lieu thereof, the lower 15 feet of a freestanding facility shall be screened by vegetation;
1855 1856 1857		(2) The use or operation of the facility shall not be attended by noise or light that is incompatible with surrounding uses, or other attributes constituting a nuisance to surrounding uses;
1858 1859 1860		(3) The facility will at all times be operated in compliance with applicable federal and state law, including law regulating radio frequencies, microwaves, and other electronic or magnetic emissions or transmissions; and
1861 1862		(4) No auxiliary generator or power source producing excessive noise or polluting emissions shall be included.
1863 1864 1865 1866	adec	Cafes, cafeterias, restaurants, and bakeries. A proposed café, cafeteria, restaurant, or ery must comply with the general criteria prescribed under section 107-400 and must provide juate exhaust air filtration systems as needed to control and capture smells created by the use to release to the outside atmosphere.
1867 1868 1869		endments to Chapter 107 Zoning, Article IV. Nonconforming Structures and Uses, Section 422 Nonconforming buildings, structures}

1870		ARTICLE IV. – NONCONFORMING STRUCTURES AND USES
1871	Sec. 107-4	22. Nonconforming buildings, structures.
1872 1873		nonconforming building or structure may, so long as it remains otherwise lawful, be subject to the following requirements and limitations:
1874 1875		Except as otherwise required by ordinance or law, a nonconforming building or structure may not be altered in a manner that increases the extent of its nonconformity.
1876 1877		Except as otherwise required by ordinance or law, a nonconforming building or structure must be brought into conformity if:
1878 1879	é	a. Fifty percent of the square footage of the building or structure is demolished, excluding a permit for interior construction or remodeling only; or
1880 1881	ł	5. If the nonconforming building or structure is moved, it shall conform to the regulations for the district within or into which it is moved.
1882 1883		The provisions of subsection (2)a of this section do not apply to the demolition of the coof of a building or structure.
1884 1885 1886 1887 1888 1889 1890		If the nonconforming building or structure, other than a dwelling, is damaged or destroyed by fire or other accident or natural means, the building official shall, upon application by the owner thereof, issue a permit for repair or reconstruction of the building or structure, provided that the repair or reconstruction conforms with the construction materials standards set forth in section 107-107, the compatibility standards set forth in section 107-116, and will not increase the extent of the nonconformity of the building or structure.
1891 1892 1893 1894 1895	t t s	If the nonconforming building or structure that is a dwelling is damaged or destroyed by fire or other accidental or natural means, the building official shall, upon application by the owner thereof, issue a permit for repair or reconstruction of the building or structure if the repair or reconstruction will not increase the extent of the nonconformity of the building or structure.
1896	(6) 1	Nothing in this article shall be deemed to:
1897	8	a. Prevent ordinary repairs to nonconforming buildings or structures;
1898 1899	ł	<ul> <li>Prevent alterations of or extensions to nonconforming building or structures as required by law or ordinance; or</li> </ul>
1900 1901 1902 1903	C	c. Prevent the restoration to a safe condition of any nonconforming building or structure, or portion thereof, declared to be unsafe by the building official or other duly authorized official.
1904 1905	{Amendme Generally;	ents to Chapter 107 Zoning, Article V. Administration and Enforcement, Division 1.
1006		ARTICLE V ADMINISTRATION AND ENFORCEMENT

1906 ARTICLE V. ADMINISTRATION AND ENFORCEMENT

1907		DIVISION 1. GENERALLY
1908	Sec.	107-442. Penalty for violation.
1909 1910 1911	(a)	If any building or structure is constructed or altered, or if any premises are used in violation of the provisions of <u>Chapter 107 or any permit</u> this article, the building official is authorized and directed to institute any appropriate action to put an end to such violation.
1912 1913 1914 1915 1916 1917 1918 1919 1920 1921 1922 1923 1924 1925 1926 1927 1928 1929 1930	(b)	Any person who violates or fails to comply with any of the requirements of this article shall be guilty of a misdemeanor and shall be liable to a fine not to exceed \$2,000.00. Each day any such violation occurs shall constitute a separate offense. Any person, firm, or corporation who violates any of the provisions of this Chapter or any permit, or fails to comply therewith, or who shall violate or fail to comply with any order or regulation made hereunder, or who shall build any project or facility in violation of any detailed statement of specification or plans submitted and approved hereunder, or any certificate or permit issued hereunder, shall, for each and every violation and noncompliance respectively be deemed guilty of a misdemeanor and upon conviction thereof shall be fined a sum not to exceed \$2,000 or the appropriate legal maximum as determined by statute. Each and every day that such violation and/or noncompliance shall exist shall be deemed a separate offense. In case any person, firm, or corporation violates any of the provisions of this Chapter or any permit or fails to comply therewith, the city, in addition to imposing the penalties above provided may institute any appropriate action or proceedings in court to prevent, restrain, correct, or abate or to prevent any illegal act, conduct, business, or use in or about any land, and the definition of any violation of the terms of this chapter or any permit as a misdemeanor, shall not preclude the city from invoking the civil remedies given it by law in such cases, but same shall be cumulative of and in addition to the penalties prescribed for such violation.
1931 1932 1933 1934	(c)	The owner or owners of any land, building or structure, or part thereof, where anything in violation of this article <u>Chapter or any permit</u> shall be placed or shall exist, and any person employed in connection therewith and who assists in the commission of such violation, shall be guilty of a misdemeanor and shall be liable to a fine not to exceed \$2,000.00.
1935 1936	(d)	Nothing herein contained shall prevent the city from taking such other lawful action as necessary to prevent or remedy any violation of this article Chapter or any permit.
1937		
1938	Secs	s. 107-443—107-459. Reserved.
1939		
1940 1941 1942	Boa	endments to Chapter 107 Zoning, Article V. Administration and Enforcement, Division 3. rd of Adjustment, Sec.107-491 Special Exception to add a special exception for 75-greenbelt action}
1943		DIVISION 3. BOARD OF ADJUSTMENT

#### 1944 Sec. 107-491.- Special exceptions

- (a) The board <u>of adjustment</u> may, in a specific case, where the board <u>of adjustment</u> makes the
   findings required under subsection (c) herein, grant the following special exceptions from the
   requirements of this division:
- 1948 (1) Permit the reconstruction of a nonconforming building or structure that has been damaged by fire or other cause;
- (2) Permit the enlargement or extension of a nonconforming use or nonconforming building
   upon the lot occupied by such use or building at the time of the passage of this division;
- (3) In undeveloped sections of the city, grant temporary and conditional permits for not more
   than two years, provided that the grant of a temporary or conditional permit shall not be
   reason or cause for extension of such permit;
- (4) Permit such modifications of yard, open space, lot area, or lot width regulations as may
   be necessary to improve a parcel of land, if the parcel is of such restricted size that it
   cannot be appropriately improved without such modification; or
- (5) Permit a public utility or public service building of a ground area or height at variance
  with those provided for the district in which such public utility or public service building
  is permitted to be located, when found reasonably necessary for the public health,
  convenience, safety or general welfare.
- (6) Permit a reduction or modification in the 75-foot setback requirements of Section 107 108(a) and/or the 75-foot greenbelt requirements of Section 107-109(a), provided that:
- a. In addition to the notice and hearing required under Subsection 107-494(a), the board 1964 of adjustment shall conduct a public hearing on the application to consider public 1965 comment and any alternative to the proposed application. The public hearing required 1966 by this subsection shall be held no less than 30 days prior to the date of any hearing at 1967 which the board of adjustment will consider action on the application. Upon the 1968 decision of the board of adjustment or upon request of the applicant, the board of 1969 adjustment may recess such public hearing, from time to time, to consider any 1970 alternative proposal. In the event the Applicant requests the board of adjustment to 1971 consider an alternative proposal, notice of the alternative proposal shall be given in 1972 the manner required by Subsection 107-491(a), and the hearing on the alternative 1973 proposal shall be set no less than 30-days prior to the date notice is given; and 1974
  - b. <u>The board of adjustment finds all of the following:</u>

1975

1976

- (i) <u>The lot to be developed has no existing 75-foot greenbelt or the existing greenbelt</u> is less than the required 75-feet;
- 1978(ii) The proposed alternative, as compared to the existing development, mitigates the1979impact of the existing development upon adjacent residential properties and/or1980improves to the greatest extent practicable the buffering of the adjacent residential1981properties, and preserves or enhances existing landscaping to the greatest1982reasonable extent;

1983	(iii) <u>The proposed alternative, as compared to the existing development, is consistent</u>
1984	with and promotes the recommendations and policies within the city's
1985	comprehensive plan;
1986	(iv) <u>The proposed alternative enhances the site, as compared to the existing</u>
1987	<u>development, without detriment to the adjacent residential properties, and</u>
1988	<u>therefore, the overall environment of the city; and</u>
1989	<ul> <li>(v) <u>The proposed alternative if granted will not have a detrimental impact on any</u></li></ul>
1990	<u>adjacent properties.</u>
1991 1992	(b) The board <u>of adjustment</u> may grant such other special exceptions as may be provided for elsewhere in this division, subject to the terms and conditions therein set out.
1993	(c) Prior to granting a special exception, the board shall make a finding that it is empowered
1994	under this chapter to grant the special exception, that the public convenience and welfare will
1995	not be substantially or permanently injured in the granting of the special exception, and that
1996	the grant of the special exception will not adversely affect the public health, convenience,
1997	safety or general welfare.
1998 1999	(d) In granting a special exception, the board <u>of adjustment</u> may prescribe appropriate conditions and safeguards in conformity with this division.
2000 2001	(e) The board <u>of adjustment</u> shall prescribe a time limit within which the action for which the special exception is required shall be begun or completed, or both. Failure to comply with the

time limits set by the board shall void the special exception.